# PARRAMATTA EAST PUBLIC SCHOOL 30-32 BRABYN STREET, NORTH PARRAMATTA,



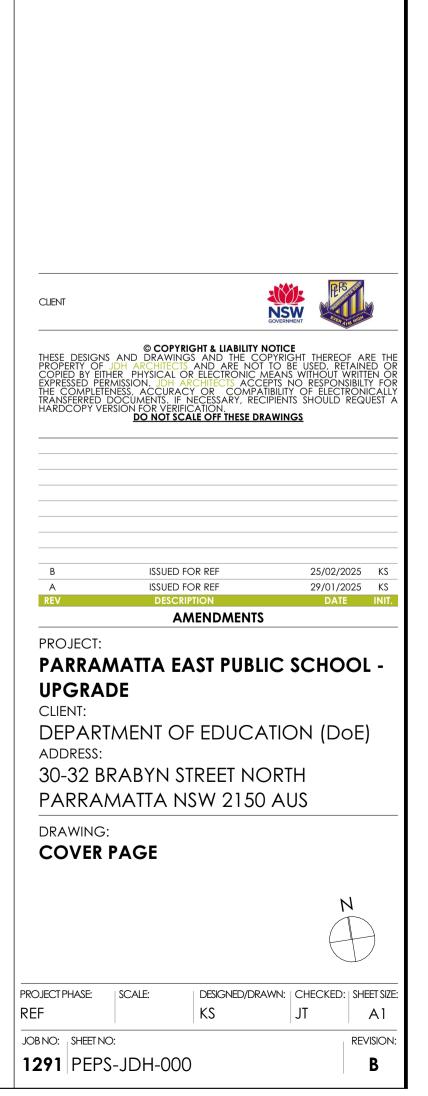
NSW, 2150, AUS

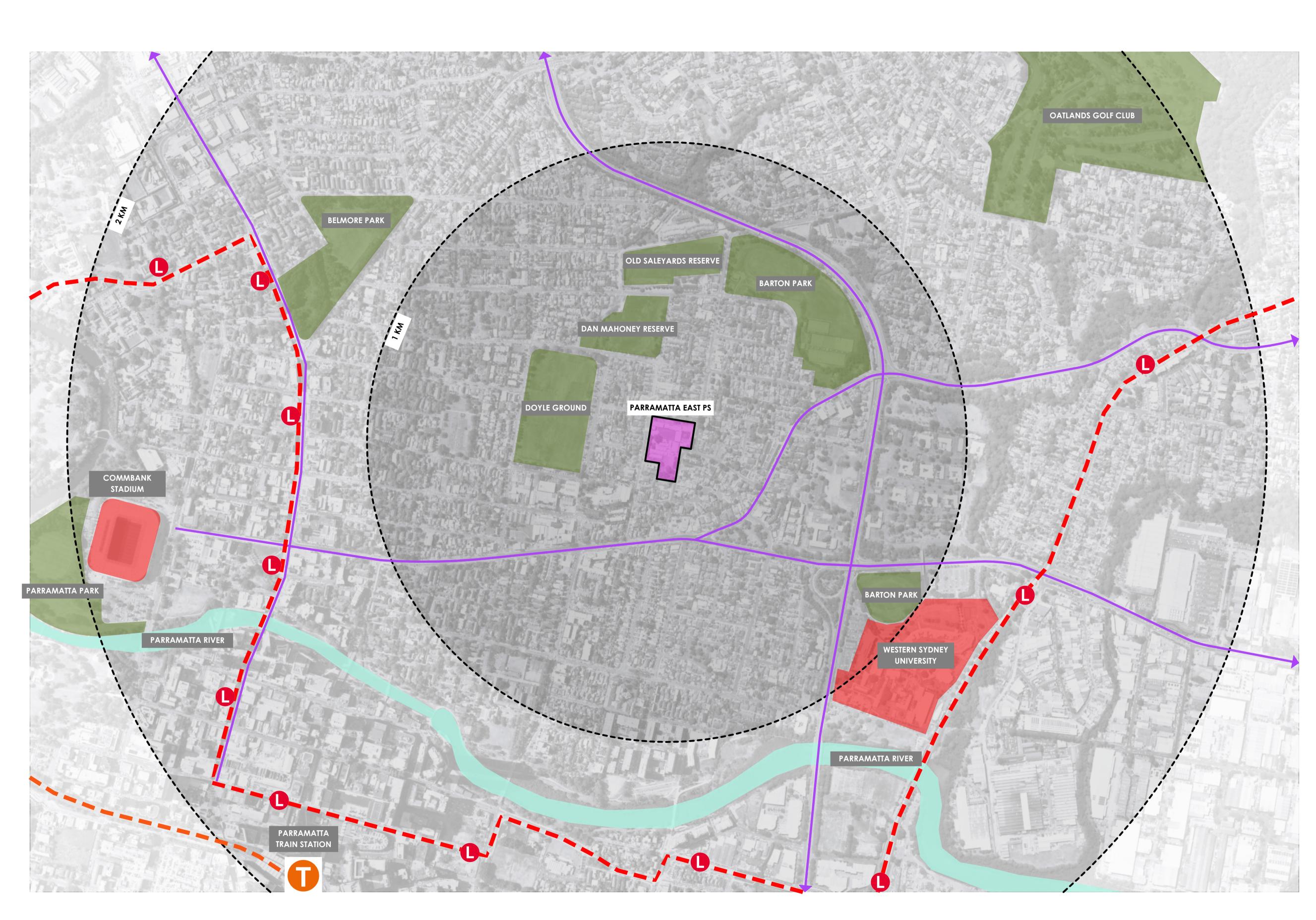
#### ARCHITECTURAL

#### REF - REVIEW OF ENVIRONMENTAL FACTORS


REF - DRAWING LIST					
AYOUT ID	LAYOUT NAME	SCALE	REVISION		
PEPS-JDH-000	COVER PAGE		В		
PEPS-JDH-001	CONNECTING TO COUNTRY				
PEPS-JDH-002	SITE CONTEXT PLAN		В		
PEPS-JDH-003	SITE PLAN EXISTING	1:500	В		
EPS-JDH-004	SITE PLAN DEMOLITION	1:500	В		
EPS-JDH-005	SITE PLAN PROPOSED	1:500	В		
EPS-JDH-006	SITE ANALYSIS PLAN	1:500	В		
EPS-JDH-007	SITE PLAN PUBLIC DOMAIN	1:700	В		
EPS-JDH-008	PUBLIC DOMAIN PLAN SHEET 1	1:200	В		
EPS-JDH-009	PUBLIC DOMAIN PLAN SHEET 2	1:200	В		
EPS-JDH-010	SITE STAGING PLAN EARLY WORKS	1:500	A		
EPS-JDH-011	SITE STAGING PLAN PROPOSED	1:500	А		
EPS-JDH-101	DEMOLITION GROUND FLOOR PLAN - SHEET 1	1:200	В		
EPS-JDH-102	DEMOLITION GROUND FLOOR PLAN SHEET 2	1:200	В		
EPS-JDH-103	GROUND FLOOR PLAN SHEET 1	1:200	В		
EPS0-JDH-104	GROUND FLOOR PLAN SHEET 2	1:200	В		
EPS-JDH-105	FIRST FLOOR PLAN	1:200	В		
EPS-JDH-106	SECOND FLOOR PLAN	1:200	В		
EPS-JDH-107	ROOF PLAN	1:200	В		
EPS-JDH-401	ELEVATION SHEET 1	1:100	В		
EPS-JDH-402	ELEVATION SHEET 2	1:100	В		
EPS-JDH-403	ELEVATION SHEET 3	1:100	В		
EPS-JDH-404	ELEVATION SHEET 4	1:100	В		
EPS-JDH-405	ELEVATION SHEET 5	1:100	В		
EPS-JDH-406	STREETSCAPE ELEVATION SHEET 1	1:200	В		
EPS-JDH-410	SECTION SHEET 1	1:100	В		
EPS-JDH-411	SECTION SHEET 2	1:100	В		
EPS-JDH-412	SECTION SHEET 3	1:100	В		
EPS-JDH-420	FENCE DETAILS	1:500	В		
EPS-JDH-421	SIGNAGE SHEET 1	1:100, 1:20	В		
EPS-JDH-501	PHOTOMONTAGE AND RENDERS		В		
EPS-JDH-601	SHADOW ANALYSIS PLAN	1:1000	В		





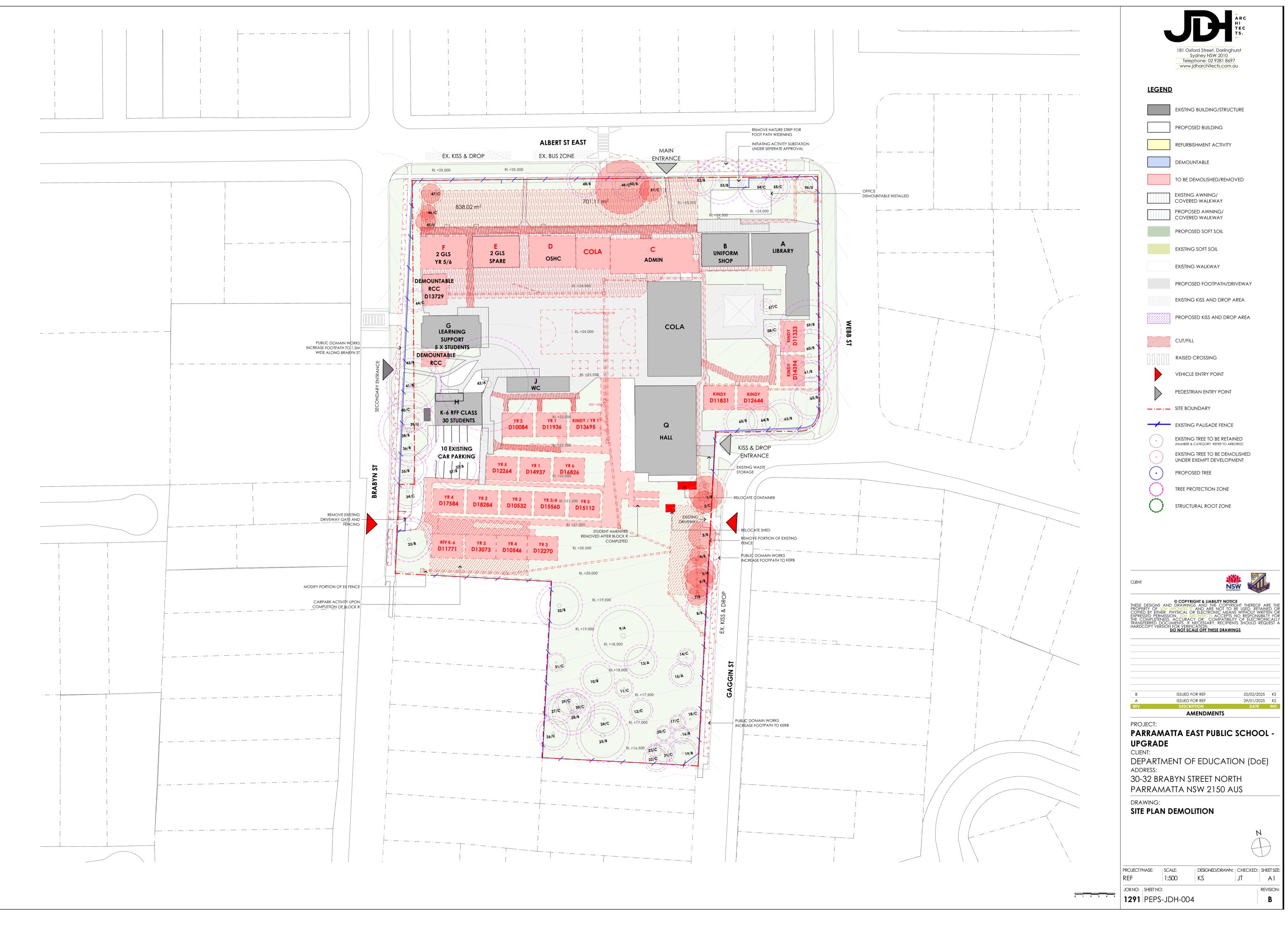


IG H T 2025 1291: 250224\_1291\_Parramatta\_East\_PS\_A3\_REF\_Mark-ups.pln\_B





	181 Oxford Street, Darlinghurst Sydney NSW 2010 Telephone: 02 9281 8697 www.jdharchitects.com.au
LEGEND	<u>)</u>
	EXISTING BUILDING/STRUCTURE
	PROPOSED BUILDING
	REFURBISHMENT ACTIVITY
	DEMOUNTABLE
	to be demolished/removed
	EXISTING AWNING/
	COVERED WALKWAY PROPOSED AWNING/
	COVERED WALKWAY
	EXISTING SOFT SOIL
	EXISTING WALKWAY
	PROPOSED FOOTPATH/DRIVEWAY
	EXISTING KISS AND DROP AREA
	PROPOSED KISS AND DROP AREA
	CUT/FILL
	RAISED CROSSING
	VEHICLE ENTRY POINT
	PEDESTRIAN ENTRY POINT
	SITE BOUNDARY
	EXISTING PALISADE FENCE
•	EXISTING TREE TO BE RETAINED (NUMBER & CATEGORY REFER TO ARBORIST)
•	EXISTING TREE TO BE DEMOLISHED UNDER EXEMPT DEVELOPMENT
$\odot$	PROPOSED TREE
$\bigcirc$	TREE PROTECTION ZONE
$\bigcirc$	STRUCTURAL ROOT ZONE
	ARCHITECTS AND ARE NOT TO BE USED, RETAINED OR PHYSICAL OR ELECTRONIC MEANS WITHOUT WRITTEN OR
	DO NOT SCALE OFF THESE DRAWINGS
В	ISSUED FOR REF 25/02/2025 KS
A REV	ISSUED FOR REF 29/01/2025 KS DESCRIPTION DATE INIT. AMENDMENTS
UPGRADE CLIENT: DEPARTME ADDRESS: 30-32 BRA	<b>TTA EAST PUBLIC SCHOOL -</b> ENT OF EDUCATION (DoE) BYN STREET NORTH .TTA NSW 2150 AUS
DRAWING: SITE PLAN E	
	N
DJECT PHASE: SC/	
F 1:5	500 KS JT A1 REVISION:
291 PEPS-JE	DH-003 B



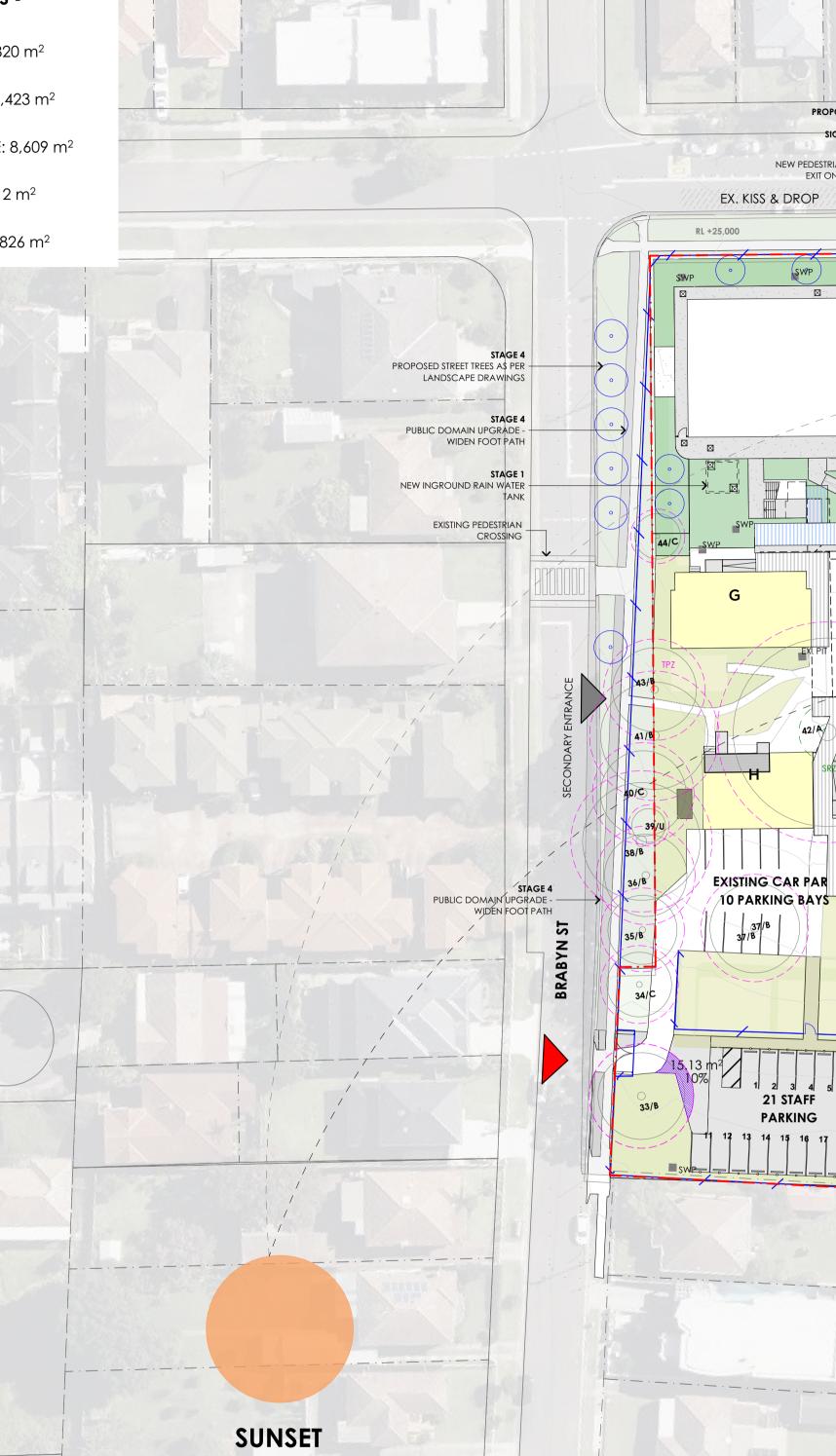


		TEC
		181 Oxford Street, Darlinghurst Sydney NSW 2010
		Telephone: 02 9281 8697 www.jdharchitects.com.au
ļ	<u>LEGEND</u>	
[		EXISTING BUILDING/STRUCTURE
[		PROPOSED BUILDING
[		REFURBISHMENT ACTIVITY
[		DEMOUNTABLE
		to be demolished/removed
[		EXISTING AWNING/ COVERED WALKWAY
[		PROPOSED AWNING/ COVERED WALKWAY
		PROPOSED SOFT SOIL
		EXISTING SOFT SOIL
		EXISTING WALKWAY
		PROPOSED FOOTPATH/DRIVEWAY
		EXISTING KISS AND DROP AREA
: [	uninin. Tittin	PROPOSED KISS AND DROP AREA
t		
Ē		CUT/FILL
		RAISED CROSSING
		VEHICLE ENTRY POINT
	$\triangleright$	PEDESTRIAN ENTRY POINT
-		SITE BOUNDARY
	•	EXISTING TREE TO BE RETAINED (NUMBER & CATEGORY REFER TO ARBORIST) EXISTING TREE TO BE DEMOLISHED
		UNDER EXEMPT DEVELOPMENT
	$\bigcirc$	
	X	STRUCTURAL ROOT ZONE
	$\bigcirc$	SINCEIONAL NOOT ZONE
CLIENT		GOVERNMENT
THESE DE PROPERTY	SIGNS AND	© COPYRIGHT & LIABILITY NOTICE DRAWINGS AND THE COPYRIGHT THEREOF ARE THE RCHITECTS AND ARE NOT TO BE USED, RETAINED OR TYSICAL OR ELECTRONIC MEANS WITHOUT WRITTEN OR TYSICAL OR ELECTRONIC MEANS WITHOUT WRITTEN OR
THE CON	APLETENESSIC APLETENESS, RED DOCUM PY VERSION I	IN. JDH ARCHITECTS ACCEPTS NO RESPONSIBILIT FOR ACCURACY OR COMPATIBILITY OF ELECTRONICALLY ARNTS. IF NECESSARY, RECIPIENTS SHOULD REQUEST A FOR VERIFICATION.
	<u>D</u>	O NOT SCALE OFF THESE DRAWINGS
В		ISSUED FOR REF 25/02/2025 KS

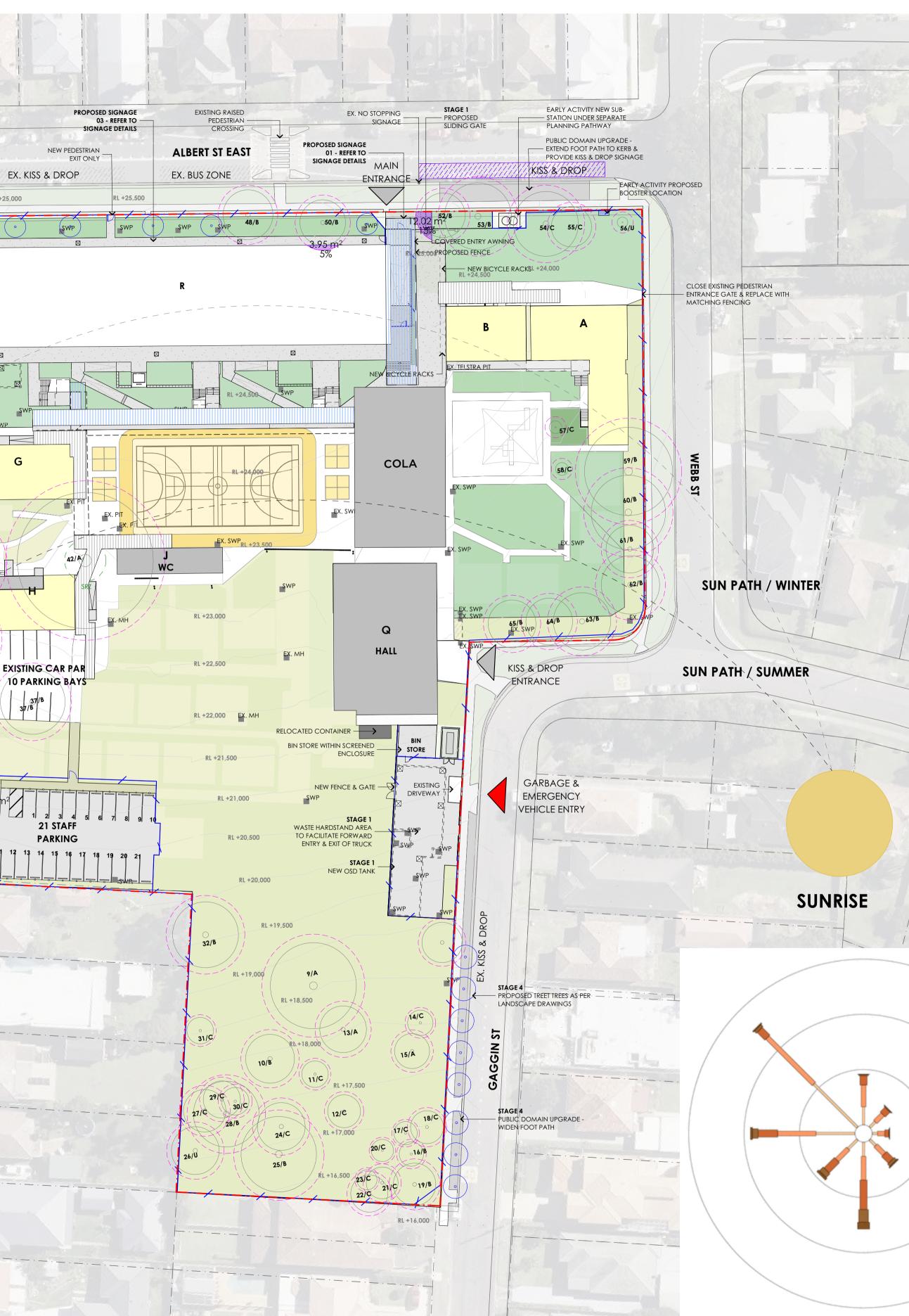


EXISTING SITE AREA: 17,820 m<sup>2</sup> EXISTING PLAY SPACE: 7,423 m<sup>2</sup> PROPOSED PLAY SPACE: 8,609 m<sup>2</sup> EXISTING SOFT SOIL: 8,912 m<sup>2</sup> PROPOSED SOFT SOIL: 8826 m<sup>2</sup>







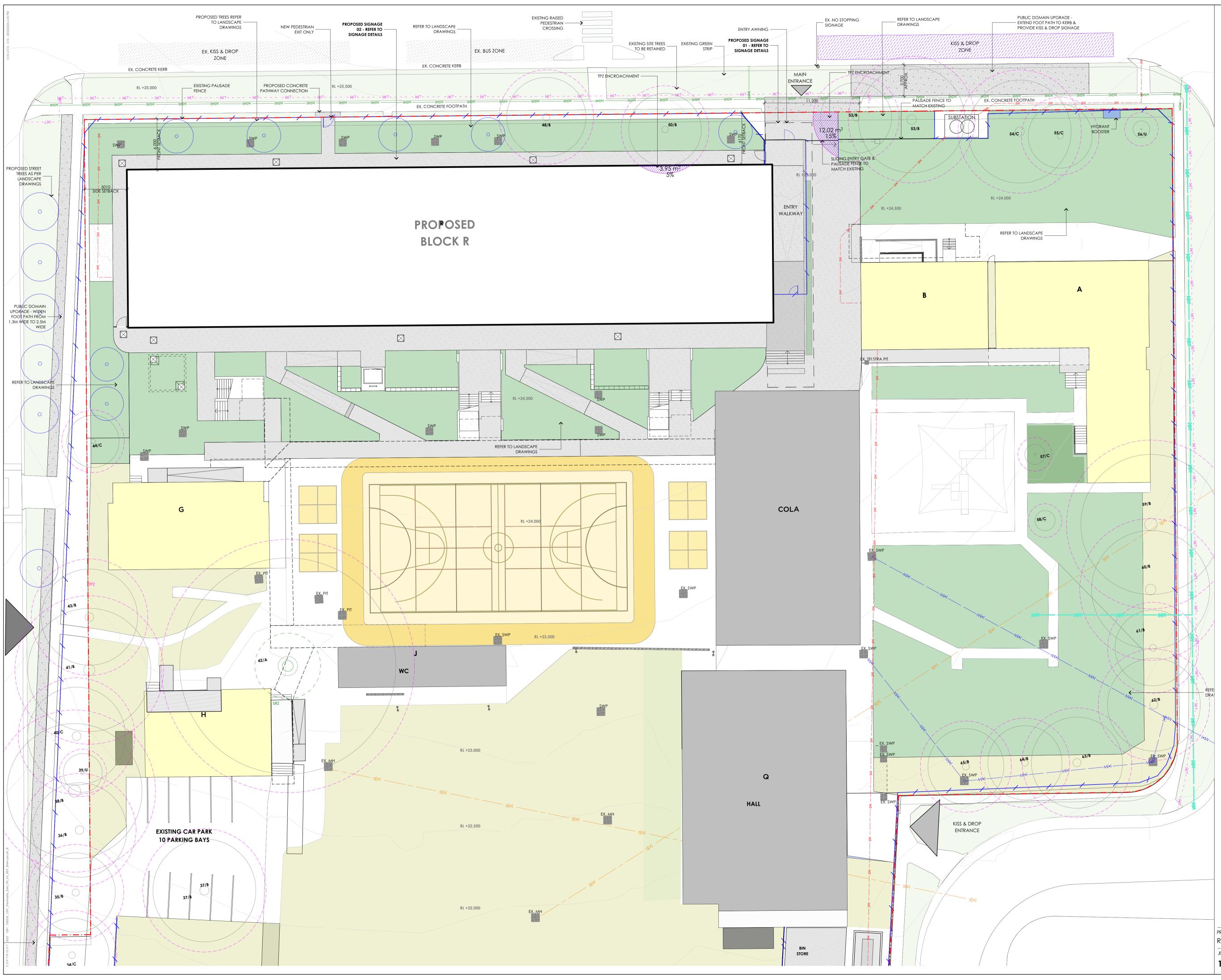


WIND ROSE DIAGRAM

1.00	- 162		
Nice			
	T		
		\ \ \ \	
		, , ,	
		1	
			I.
			/
			/ /
/	/ / /		
-	20%		30%
10%	20%		0%
/	/		
	/	/	
	/		

	-	
		181 Oxford Street, Darlinghurst Sydney NSW 2010
		Telephone: 02 9281 8697 www.jdharchitects.com.au
	LEGEND	
		EXISTING BUILDING/STRUCTURE
		PROPOSED BUILDING
		REFURBISHMENT ACTIVITY
		DEMOUNTABLE
		to be demolished/removed
		EXISTING AWNING/ COVERED WALKWAY
		PROPOSED AWNING/ COVERED WALKWAY
		PROPOSED SOFT SOIL
		EXISTING SOFT SOIL
		EXISTING WALKWAY
		PROPOSED FOOTPATH/DRIVEWAY
		EXISTING KISS AND DROP AREA
		PROPOSED KISS AND DROP AREA
		CUT/FILL
		RAISED CROSSING
		VEHICLE ENTRY POINT
		PEDESTRIAN ENTRY POINT
		SITE BOUNDARY
		EXISTING PALISADE FENCE
	0	EXISTING TREE TO BE RETAINED (NUMBER & CATEGORY REFER TO ARBORIST)
	•	EXISTING TREE TO BE DEMOLISHED UNDER EXEMPT DEVELOPMENT
	$\overline{(\cdot)}$	PROPOSED TREE
	Ŏ	TREE PROTECTION ZONE
	Õ	STRUCTURAL ROOT ZONE
PROPE COPIEI EXPRES THE CO TRANSF	D BY EITHER PH SED PERMISSIC DMPLETENESS, ERRED DOCUM COPY VERSION	© COPYRIGHT & LIABILITY NOTICE DRAWINGS AND THE COPYRIGHT THEREOF ARE THE RCHITECTS AND ARE NOT TO BE USED, RETAINED OF HYSICAL OR ELECTRONIC MEANS WITHOUT WRITTEN OF ACCURACY OR COMPATIBILITY OF ELECTRONICALLY MENTS. IF NECESSARY, RECIPIENTS SHOULD REQUEST AF FOR VERIFICATION. O NOT SCALE OFF THESE DRAWINGS
B A REV		ISSUED FOR REF         25/02/2025         KS           ISSUED FOR REF         29/01/2025         KS           DESCRIPTION         DATE         INIT.
PRO. PRO. PAR UPC CLIEN DEF ADD	RRAMAI GRADE NT: PARTME RESS:	ISSUED FOR REF 29/01/2025 KS
PAF	RRAMA	ITA NSW 2150 AUS
	WING: ANALY	SIS PLAN
		N
ROJECT PH	HASE:   SCAI	LE:   DESIGNED/DRAWN:   CHECKED:   SHEET SIZE
EF	1:50	00 KS JT A1
	SHEET NO: PEPS-JD	PH-006 B

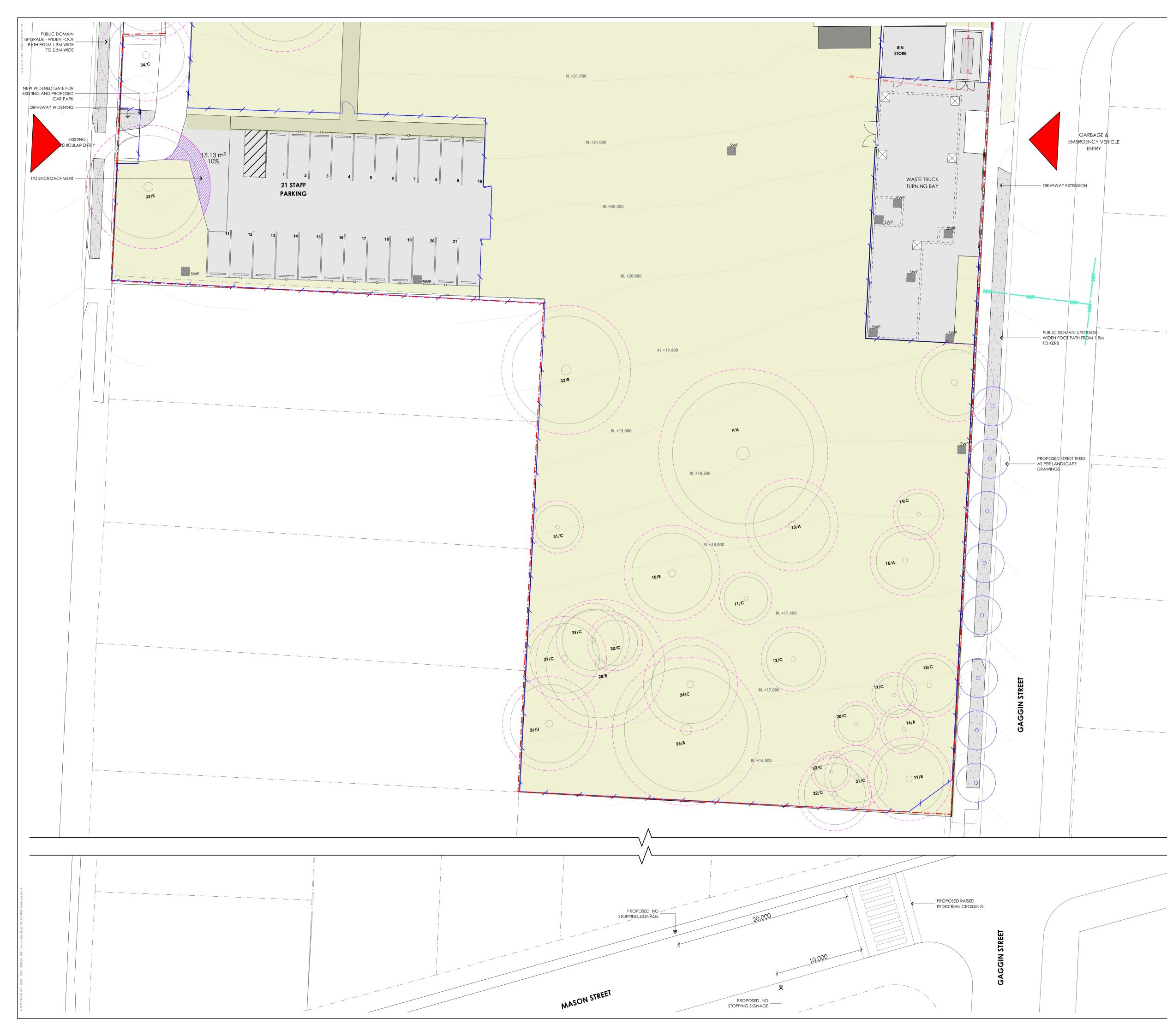




		ONE		
		SOVERNMENT	<b>R</b> B	2
© COPYR AND DRAWIN	RIGHT & LIABILI GS_AND_THE		THEREOF A	
NESS, ACCURA(	CY OR COM	LCEPIS NO	RESPONSIBILI	TFC
rsion for verif	ICATION.		HOULD REQI	JESI
	-		25/02/2025	KS KS
DESCR	IPTION	ITS	DATE	INI
DE				
DARANIC				
RABYN S MATTA N			,	
	ISW 215	50 AUS		
	ISW 215	50 AUS	Z	
	PLAN S	50 AUS	N HECKED: SHE	)
	AND DRAWING JOH ARCHITECT ER PHYSICAL C MISSION. JDH A NESS, ACCURAC DOCUMENTS. IF SION FOR VERIF DO NOT SC ISSUED I ISSUED I ISSUED I DESCR AI	AND DRAWINGS AND THE DH ARCHITECTS AND ARE N ER PHYSICAL OR ELECTRONI MISSION. JDH ARCHITECTS AN DOCUMENTS. IF NECESSARY, I SION FOR VERIFICATION. DO NOT SCALE OFF THESE ISSUED FOR REF ISSUED FOR REF DESCRIPTION AMENDMEN MATTA EAST PUE DE	© COPYRIGHT & LIABILITY NOTICE AND DRAWINGS AND THE COPYRIGHT IDH ARCHITECTS AND ARE NOT TO BE LE R PHYSICAL OR ELECTRONIC MEANS W MISSION. JDH ARCHITECTS ACCEPTS NO VESS, ACCURACY OR COMPATIBILITY O JOCUMENTS. IF NECESSARY, RECIPIENTS S ISTON FOR VERIFICATION. DO NOT SCALE OFF THESE DRAWINGS DO NOT SCALE OFF THESE DRAWINGS ISSUED FOR REF ISSUED FOR REF DESCRIPTION AMENDMENTS MATTA EAST PUBLIC SC DE	COPYRIGHT & LIABILITY NOTICE AND DRAWINGS AND THE COPYRIGHT THEREOF AND IDEN ARCHITECTS AND ARE NOT TO BE USED, RETAINIT MISSION. JOH ARCHITECTS ACCEPTS NO RESPONSIBIL MISSION. JOH ARCHITECTS ACCEPTS NO RESPONSIBIL SOCUMENTS. IF NECESSARY, RECIPIENTS SHOULD REQU SION FOR VERIFICATION. DO NOT SCALE OFF THESE DRAWINGS  ISSUED FOR REF 25/02/2025 ISSUED FOR REF 25/02/2025 DESCRIPTION DATE AMENDMENTS  MATTA EAST PUBLIC SCHOOL







	ARC HI TEC TS.
	181 Oxford Street, Darlinghurst Sydney NSW 2010 Telephone: 02 9281 8697 www.jdharchitects.com.au
	LEGEND
· · · · · · · · _	EXISTING BUILDING/STRUCTURE
	DEMOUNTABLE
	TO BE DEMOLISHED/REMOVED
	COVERED WALKWAY PROPOSED AWNING/ COVERED WALKWAY
	PROPOSED SOFT SOIL
	EXISTING SOFT SOIL
	EXISTING WALKWAY
	PROPOSED FOOTPATH/DRIVEWAY
	EXISTING KISS AND DROP AREA
	PROPOSED KISS AND DROP AREA
_ · _ · _ · _ · _ · _ · _ · _ · _ · _	CUT/FILL
	VEHICLE ENTRY POINT
	EXISTING PALISADE FENCE     EXISTING TREE TO BE RETAINED
	(NUMBER & CATEGORY REFER TO ARBORIST) EXISTING TREE TO BE DEMOLISHED
	UNDER EXEMPT DEVELOPMENT     PROPOSED TREE
· · · · · · · · _	TREE PROTECTION ZONE
	STRUCTURAL ROOT ZONE
	CLENT
	CLENT CLENT
	B         ESCUE           B         ESCUE FOR REF
	COPYRIGHT & LIABILITY NOTICE      PROPERTY OF JDH ARCHITECTS AND ARE NOT TO BE USED, RETAINED OR     COPIED BY EITHER PHYSICAL OR ELECTRONIC MEANS WITHOUT WRITTEN OR     EXPRESSED PERMISSION. JDH ARCHITECTS ACCEPTS NO RESPONSIBILITY FOR     THE COMPLETENESS, ACCURACY OR COMPATIBILITY OF ELECTRONICALLY     TRANSFERRED DOCUMENTS. IF NECESSARY, RECIPIENTS SHOULD REQUEST A     HARDCOPY VERSION FOR VERIFICATION.     DO NOT SCALE OFF THESE DRAWINGS
	Descent       Descent         B       ESSUED FOR REF       25/02/2025       K3         A       ISSUED FOR REF       29/01/2025       K3
	B         ISSUED FOR REF         25/02/2025         KS           B         ISSUED FOR REF         29/01/2025         KS           A         ISSUED FOR REF         29/01/2025         KS
	B       ESSUED FOR REF       25/02/2025       KS         A       SSUED FOR REF       29/01/2025       KS         B       SSUED FOR REF       29/01/2025       KS         CO       DATE       NIT         B       SSUED FOR REF       29/01/2025       KS         CO       DATE       NIT         B
	B       ISSUED FOR REF       25/02/2025       KS         A       ISSUED FOR REF       29/01/2025       KS         NEROPERTS       Exercise       Issued FOR REF       29/01/2025       KS         A       ISSUED FOR REF       29/01/2025       KS         A       ISSUED FOR REF       29/01/2025       KS         COLOR       DATE       INIT         B       ISSUED FOR REF       29/01/2025       KS         A       ISSUED FOR REF       29/01/2025       KS         END       DATE       INIT         B       DATE       INIT
	B         ESSUED FOR REF         25/02/2025         KS           A         ESSUED FOR REF         29/01/2025         KS           NOT SCALE OFF THOUSE AND THE COPYRIGHT ON CONSISTENT OF COPYRIGHT OF THE SCALE OFF THESE OFFICIATION.         COMPARING CONSISTENT OF COPYRIGHT OF COPYRI
	Descent         Descent           B         ISSUED FOR REF         25/02/2025         KS           A         ISSUED FOR REF         29/01/2025         KS           A         ISSUED FOR REF         29/01/2025         KS           Net Description         Date Nutrie         Date Nutrie         Date Nutrie
	B       ISSUED FOR REF       25/02/2025       KS         A       ISSUED FOR REF       29/01/2025       KS         REV       DESCRIPTION       DATE       NUT
	B       ISSUED FOR REF       25/02/2025       Ks         A       ISSUED FOR REF       29/01/2025       Ks         A       ISSUED FOR REF       29/01/2025       Ks         CHARAMATTA EAST PUBLIC SCHOOL (Doel)       DATE       INIT         B       ISSUED FOR REF       29/01/2025       Ks         CHARAMATTA EAST PUBLIC SCHOOL (Doel)       INIT       AMENDAMINS         B       ISSUED FOR REF       29/01/2025       Ks         CHENT       INIT       INIT       INIT         A       ISSUED FOR REF       29/01/2025       Ks         MARENTA       ISSUED FOR REF       29/01/2025       Ks         MARENTA       ISSUED FOR REF       29/01/2025       Ks         MARENTA       IS
	NUMBER       NUMBER         POPUMINGS AND THE COPYING PREPARATION OF PROPERTY OF LADAR PROVINGS AND THE COPYING PREPARATION OF PROPERTY OF LADAR PROVINCE AND ARE NOT TO BE USED. RELATION OF PROPERTY OF LADAR PROVINCE AND ARE NOT TO BE USED. RELATION OF PROPERTY OF LADAR PROVINCE AND ARE NOT TO BE USED. RELATION OF PROPERTY OF LADAR PROVINCE AND ARE NOT TO BE USED. RELATION OF PROPERTY OF LADAR PROVINCE AND ARE NOT TO BE USED. RELATION OF PROPERTY OF LADAR PROVINCE AND ARE NOT THESE DRAWINGS         Image: Decomposition of the copy of the sector of

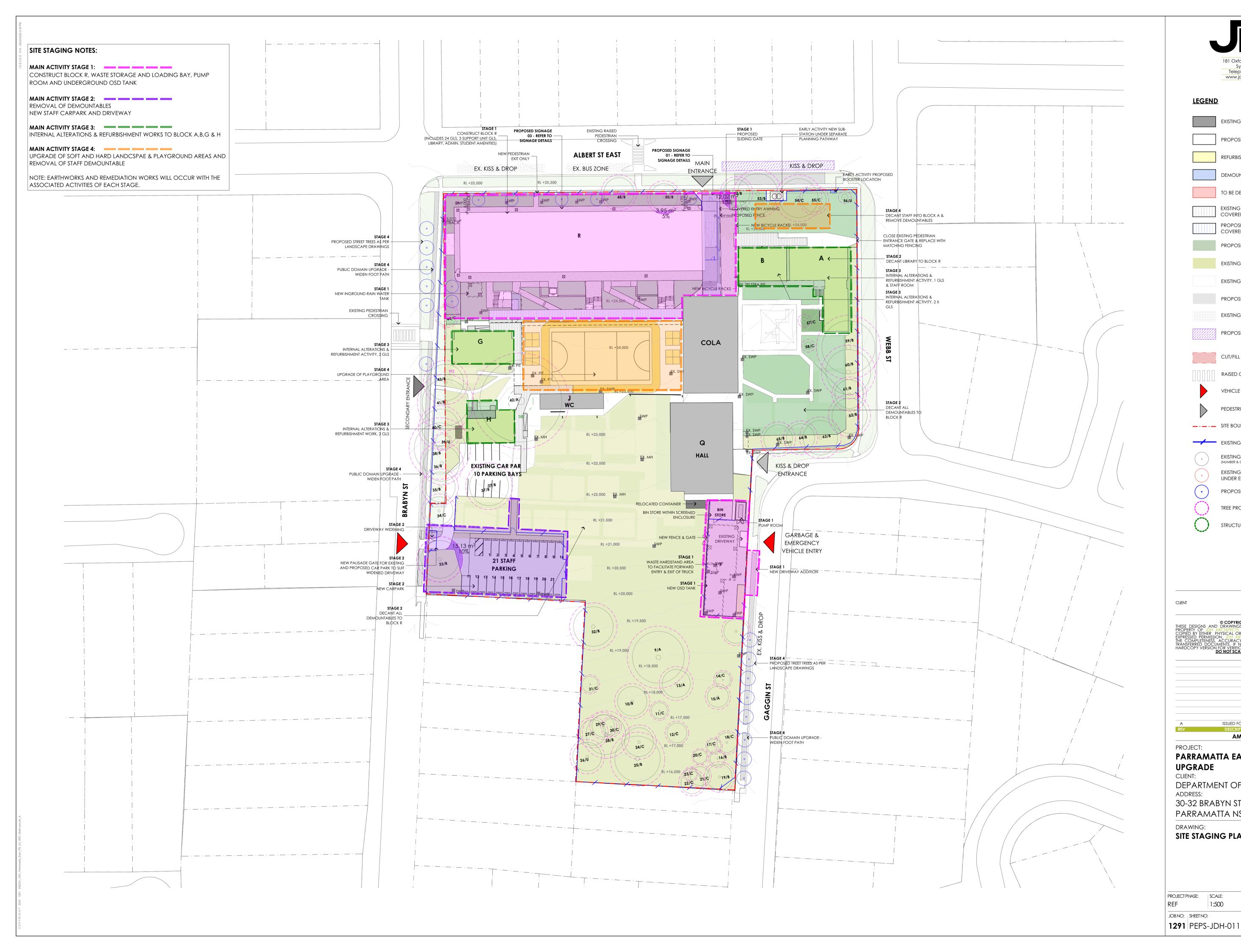
SITE STAGING NOTES:	
EARLY ACTIVITY STAGE 1 (INITIATING WORKS):	
IRACE ALL NBN	
FRACE ALL PA CONNECTIONS FROM PA HEAD END	
RENCHING FOR INGROUND SERVICES PRIOR TO INSTALLATION OF	
ADMIN DFEMOUNTABLE, HYDRANT BOOSTER, ELECTRICAL MAINS	
IREE REMOVAL	
EARLY ACTIVITY STAGE 2:	
ADMIN & STAFF DEMOUNTABLE INSTALLED	
EARLY ACTIVITY STAGE 3:	
DECANT ADMIN & STAFF TO DEMOUNTABLE	
DECANT 2 X GLS IN BLOCK F TO BLOCK B	
REMOVE RCC DEMOUNTABLE	

DEMOLITION OF ASSOCIATED RAMPS & WALKWAYS EARLY ACTIVITY STAGE 4: DEMOLITION OF BLOCKS C, D, E, F & COLA

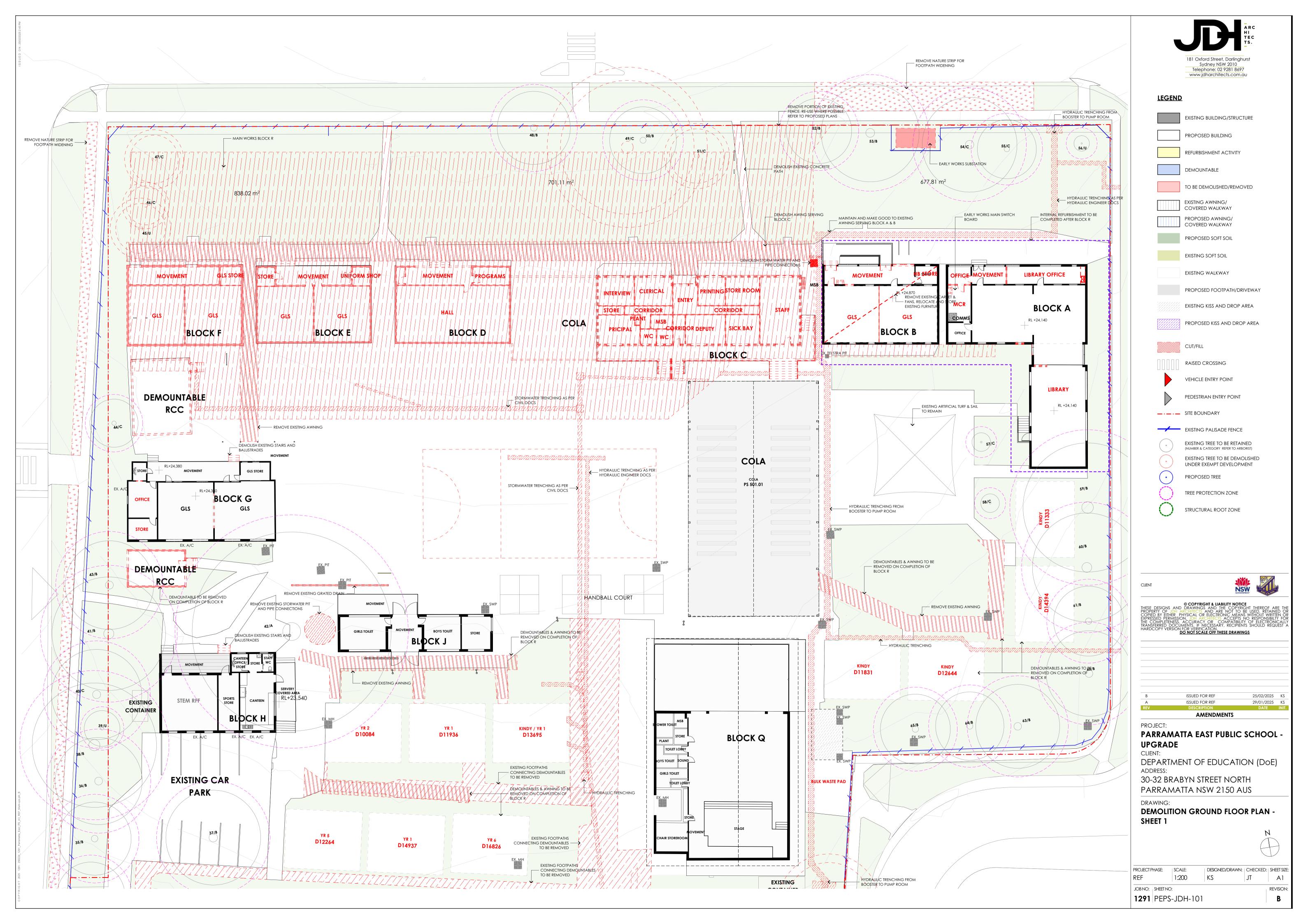
DEMOLITION OF BLOCKS C, D, E, F & COLA DEMOLITION OF ASSOCIATED RAMPS & WALKWAYS



		181 Oxford Street, Darlinghurst Sydney NSW 2010 Telephone: 02 9281 8697 www.jdharchitects.com.au
EXISTING BUILDING/STRUCTURE         PROPOSED BUILDING         REFURBISHMENT ACTIVITY         DEMOUNTABLE         PROPOSED SOFT SOL         EXISTING AWING/ COVERED WALKWAY         PROPOSED SOFT SOL         EXISTING KISS AND DROP AREA         PROPOSED TRUE		
PROPOSED BUILDING  PROPOSED BUILDING  PROPOSED AUTORIA  DEMOUNTABLE  DO BE DEMOULSHED/REMOVED  DEMOUNTABLE  DO BE DEMOULSHED/REMOVED  DEMOUNTABLE  DO BE DEMOULSHED/REMOVED  DEMOUNTABLE  PROPOSED SOFT SOIL  EXISTING SOFT SOIL  EXISTING SOFT SOIL  EXISTING SOFT SOIL  EXISTING VALKWAY  PROPOSED FOOTPATH/DRIVEWAY  PROPOSED TERE PROPOSED AND DRIVENTION FOR THE FOOTPACTORE  PROPOSED FOR THE FOOTPACTORE PROPOSED AND DRIVENTION FOR THE PROPOSED FOR		
REFURBISHMENT ACTIVITY         DEMOUNTABLE         TO BE DEMOUSHED/REMOVED         ENSTING AWING/ COVERED WALKWAY         PROPOSED AWING/ COVERED WALKWAY         PROPOSED FOOTPATH/DRIVEWAY         ENSTING SOFT SOIL         EXISTING WALKWAY         PROPOSED FOOTPATH/DRIVEWAY         EXISTING WALKWAY         PROPOSED FOOTPATH/DRIVEWAY         EXISTING KISS AND DROP AREA         EXISTING KISS AND DROP AREA         EXISTING FALSADE FENCE         EXISTING PALISADE FENCE         EXISTING THEE TO BE REFLAINED         EXISTING FALSADE FENCE         EXISTING THEE TO BE REFLAINED         EX		EXISTING BUILDING/STRUCTURE
		PROPOSED BUILDING
TO BE DEMOLISHED/REMOVED         ENSTING AWINING/ COVERED WALKWAY         PROPOSED AWINING/ COVERED WALKWAY         PROPOSED SOFI SOL         ENSTING SOFI SOL         ENSTING WALKWAY         PROPOSED FOOTPATH/DRIVEWAY         ENSTING WALKWAY         PROPOSED FOOTPATH/DRIVEWAY         ENSTING WALKWAY         PROPOSED KISS AND DROP AREA         PROPOSED TREE		REFURBISHMENT ACTIVITY
EVISITING AWNING/   PROPOSED AWNING/   COVERED WALKWAY   PROPOSED SOIL   EXISTING SOFT SOIL   EXISTING WALKWAY   PROPOSED FOOTPATH/DRIVEWAY   EXISTING KASS AND DROP AREA   PROPOSED KISS AND DROP AREA   PROPOSED TREE   PROPOSED TREE   PROPOSED TREE   PROPOSED TREE   PROPOSED FREE   PROPOSED BRANKING ALL ROOT ZONE   STRUCTURAL ROOT ZONE   STRUCTURAL ROOT ZONE   PROPOSED BRANKING ALL ROOT ZONE   PROPOSED READ BRANKING ALL ROOT ZONE   PROPOSED REA		DEMOUNTABLE
COVERED WALKWAY  PROPOSED SOFT SOIL  EXISTING SOFT SOIL  EXISTING SOFT SOIL  EXISTING WALKWAY  PROPOSED FOOTPATH/DRIVEWAY  PROPOSED FOOTPATH/DRIVEWAY  PROPOSED FOOTPATH/DRIVEWAY  PROPOSED FOOTPATH/DRIVEWAY  PROPOSED KISS AND DROP AREA  PROPOSED KISS AND DROP AREA PROPOSED  PRO		
COVERED WALKWAY  PROPOSED SOFT SOIL  EXISTING SOFT SOIL  EXISTING SOFT SOIL  EXISTING WALKWAY  PROPOSED FOOTPATH/JORIVEWAY  EXISTING KISS AND DROP AREA  PROPOSED KISS AND DROP AREA  CUT/FILL  ARASED CROSSING  VEHICLE ENTRY POINT  PEDESTRIAN ENTRY POINT  FEDESTRIAN ENTRY POINT  SITE EOUNDARY  EXISTING TREE TO BE RETAINED  FOOPSED TREE  EXISTING TREE TO BE RETAINED  FOOPSED TREE  FERE PROTECTION ZONE  STRUCTURAL ROOT ZONE  CUT/FILL  CUT/FILL CUT/FILL CUT		COVERED WALKWAY
EXISTING WALKWAY         PROPOSED FOOTPATH/DRIVEWAY         EXISTING KISS AND DROP AREA         PROPOSED TREE         PROPOSE		PROPOSED SOFT SOIL
PROPOSED FOOTPATH/DRIVEWAY         EXISTING KISS AND DROP AREA         PROPOSED TREE         PROPOSED TREE     <		EXISTING SOFT SOIL
EXISTING KISS AND DROP AREA PROPOSED KISS AND DROP AREA CUT/FILL FILL CUT/FILL CUT/F		EXISTING WALKWAY
EXISTING KISS AND DROP AREA  PROPOSED KISS AND DROP AREA  CUT/FILL  CUT/FILL CU		PROPOSED FOOTPATH/DRIVEWAY
CUT/FILL  CUT/FILL CUT		EXISTING KISS AND DROP AREA
A ISSUED FOR REF A ISSUE A ISSUED FOR REF A ISSUE A ISSUE A ISSUE A ISSUED FOR R		PROPOSED KISS AND DROP AREA
VEHICLE ENTRY POINT         PEDESTRIAN ENTRY POINT         SITE BOUNDARY         EXISTING PALISADE FENCE         PEDESTRIAN ENTRY POINT         PENSITING TREE TO BE RETAINED         PROPOSED TREE         PROPOSED TREE         TREE PROTECTION ZONE         STRUCTURAL ROOT ZONE         STRUCTURAL ROOT ZONE         PESEDEGISS AND DEAMING AND ARE NOT COME         PESEDEGISS AND DEAMING AND ARE NOT COME HEADENALLY A		CUT/FILL
PEDESTRIAN ENTRY POINT  SITE BOUNDARY  EXISTING PALISADE FENCE  EXISTING TREE TO BE RETAINED NUMBER & CATEGORY REFERENCE AREDMOST  EXISTING TREE TO BE DEMOUSHED UNDER EXEMPT DEVELOPMENT  PROPOSED TREE  TREE PROTECTION ZONE  TRUE TURAL ROOT ZONE  CLENT  CLENT CLENT  CLENT  CLENT  CLENT  C		RAISED CROSSING
		VEHICLE ENTRY POINT
EXISTING PALISADE FENCE  EXISTING TREE TO BE RETAINED PROPOSED TREE  PROPOSED TREE  TREE PROTECTION ZONE  CLENT		PEDESTRIAN ENTRY POINT
<ul> <li>EXISTING TREE TO BE RETAINED INVINIER &amp; CATEGORY REFER TO ARBORSTI <ul> <li>EXISTING TREE TO BE DEMOLISHED UNDER EXEMPT DEVELOPMENT</li> <li>PROPOSED TREE</li> <li>TREE PROTECTION ZONE</li> <li>STRUCTURAL ROOT ZONE</li> </ul> </li> <li>CLEM <ul> <li>CLEM</li> </ul> </li> <li>CLEM</li> <li>CLEM</li> <li>CLEM</li> <li>CLEM</li> <li>CLEM</li> <li>STRUCTURAL ROOT ZONE</li> <li>STRUCTURAL ROOT ZONE</li> <li>STRUCTURAL ROOT ZONE</li> </ul> <li>CLEM</li> <li>CLEM</li> <li>CLEM</li> <li>CLEM</li> <li>STRUCTURAL ROOT ZONE</li> <li>STRUCTURAL ROOT ZONE</li> <li>STRUCTURAL ROOT ZONE</li> <li>STRUCTURAL ROOT ZONE</li> <li>STRUCTURAL ROOT DE LINERCO AREA NOT REFERENCE AND ARE NOT REFERENCE A</li>	-·-·-	SITE BOUNDARY
INUMARER & CATEGORY REFER TO ABORSI)  INUMARER & CATEGORY REFERENCE  INTER PROTECTION ZONE  INTER OF CONVERTING THESE DEVICES  INTER OF CONVERTING THESE DEVICES AND THE CONVERTING THE PROTECTION CONE  INTER OF CONVERTING THE OPTIMUM PROTECTION CONE  INTER OF CONVERTING THESE DEVICES AND THE CONVERTING THE PROTECTION CONE  INTER OF CONVERTING THE OPTIMUM PROTECTION CONE  INTER OF CONVERTING THE OPTIMUM PROTECTION CONCERNMENT OF ELECTRONIC ACTIVE MARCOOPY VERSION TO A CONVERTING THE OPTIMUM PROTECTION CONCERNMENT OF ELECTRONIC ACTIVE MARCOOPY VERSION TO CONCENT ON AND PROTECTION CONCERNMENT OF ELECTRONIC ACTIVE MARCOOPY VERSION TO CONCENT ON AND PROTECTION CONCENT		EXISTING PALISADE FENCE
UNDER EXEMPT DEVELOPMENT PROPOSED TREE  TREE PROTECTION ZONE  TREE PROTECTION ZONE  TREE PROTECTION ZONE  TRUCTURAL ROOT ZONE  TRUCTURAL ROOT ZONE  TRUCTURAL ROOT ZONE  CLENT  C	0	
	•	
STRUCTURAL ROOT ZONE	$\overline{\mathbf{\cdot}}$	PROPOSED TREE
	$\bigcirc$	TREE PROTECTION ZONE
COPYINGENT & LIABULY NOTICE  THESE DESIGNS AND DRAWINGS AND THE COPYINGENT HEREOF ARE THE  PROFERENT OF THE APPCHICUS AND ARE NOT TO BE USED REFAINED OF  PROFERENT OF THESE DRAWINGS AND THE COPYINGENT FOR THESE DRAWINGS  A SSUED FOR REF 25/02/2025 KS  REV DESCRIPTION DATE INTER  A SSUED FOR REF 25/02/2025 KS  REV DESCRIPTION DATE INTER  A SSUED FOR REF 25/02/2025 KS  REV DESCRIPTION DATE INTER  PROJECT:  PARRAMATTA EAST PUBLIC SCHOOL A  UPGRADE  CLIENT:  DEPARTMENT OF EDUCATION (DOE)  ADDRESS:  30-32 BRABYN STREET NORTH  PARRAMATTA NSW 2150 AUS  DRAWING:  SITE STAGING PLAN EARLY WORKS   VECTPHASE  SCALE  CLIENT:  DECHART S  PROJECT:  CLIENT:  DEPARTMENT OF EDUCATION (DOE)  ADDRESS:  30-32 BRABYN STREET NORTH  PARRAMATTA NSW 2150 AUS  DRAWING:  SITE STAGING PLAN EARLY WORKS   VECTPHASE  F 1:500 KS JT AL A  REVISION:	$\bigcirc$	STRUCTURAL ROOT ZONE
REV       DESCRIPTION       DATE       INIT.         AMENDMENTS         PROJECT:         PARRAMATTA EAST PUBLIC SCHOOL -         UPGRADE         CLIENT:         DEPARTMENT OF EDUCATION (DOE)         ADDRESS:         30-32 BRABYN STREET NORTH         PARRAMATTA NSW 2150 AUS         DRAWING:         SITE STAGING PLAN EARLY WORKS         DESIGNED/DRAWN: CHECKED: SHEET SIZE:         F       1:500       KS       JT       A1         BNO: SHEET NO:	THESE DESIGNS AND PROPERTY OF JDH A COPIED BY EITHER PH EXPRESSED PERMISSIO THE COMPLETENESS, TRANSFERRED DOCUM HARDCOPY VERSION F	DRAWINGS AND THE COPYRIGHT THEREOF ARE THE RCHITECTS AND ARE NOT TO BE USED, RETAINED OR HYSICAL OR ELECTRONIC MEANS WITHOUT WRITTEN OR N. JDH ARCHITECTS ACCEPTS NO RESPONSIBILITY FOR ACCURACY OR COMPATIBILITY OF ELECTRONICALLY MENTS. IF NECESSARY, RECIPIENTS SHOULD REQUEST A OR VERIFICATION.
UPGRADE CLIENT: DEPARTMENT OF EDUCATION (DoE) ADDRESS: 30-32 BRABYN STREET NORTH PARRAMATTA NSW 2150 AUS DRAWING: SITE STAGING PLAN EARLY WORKS N DESIGNED/DRAWN: CHECKED: SHEET SIZE: F 1:500 KS JT A1	REV	DESCRIPTION DATE INIT.
DJECT PHASE: SCALE: DESIGNED/DRAWN: CHECKED: SHEET SIZE: F 1:500 KS JT A1 BNO: SHEET NO: REVISION:	UPGRADE CLIENT: DEPARTME ADDRESS: 30-32 BRAE PARRAMAT	NT OF EDUCATION (DoE) SYN STREET NORTH ITA NSW 2150 AUS
EF 1:500 KS JT A1 BINO: SHEETINO: REVISION:		
		E: DESIGNED/DRAWN:   CHECKED:   SHEET SIZE:

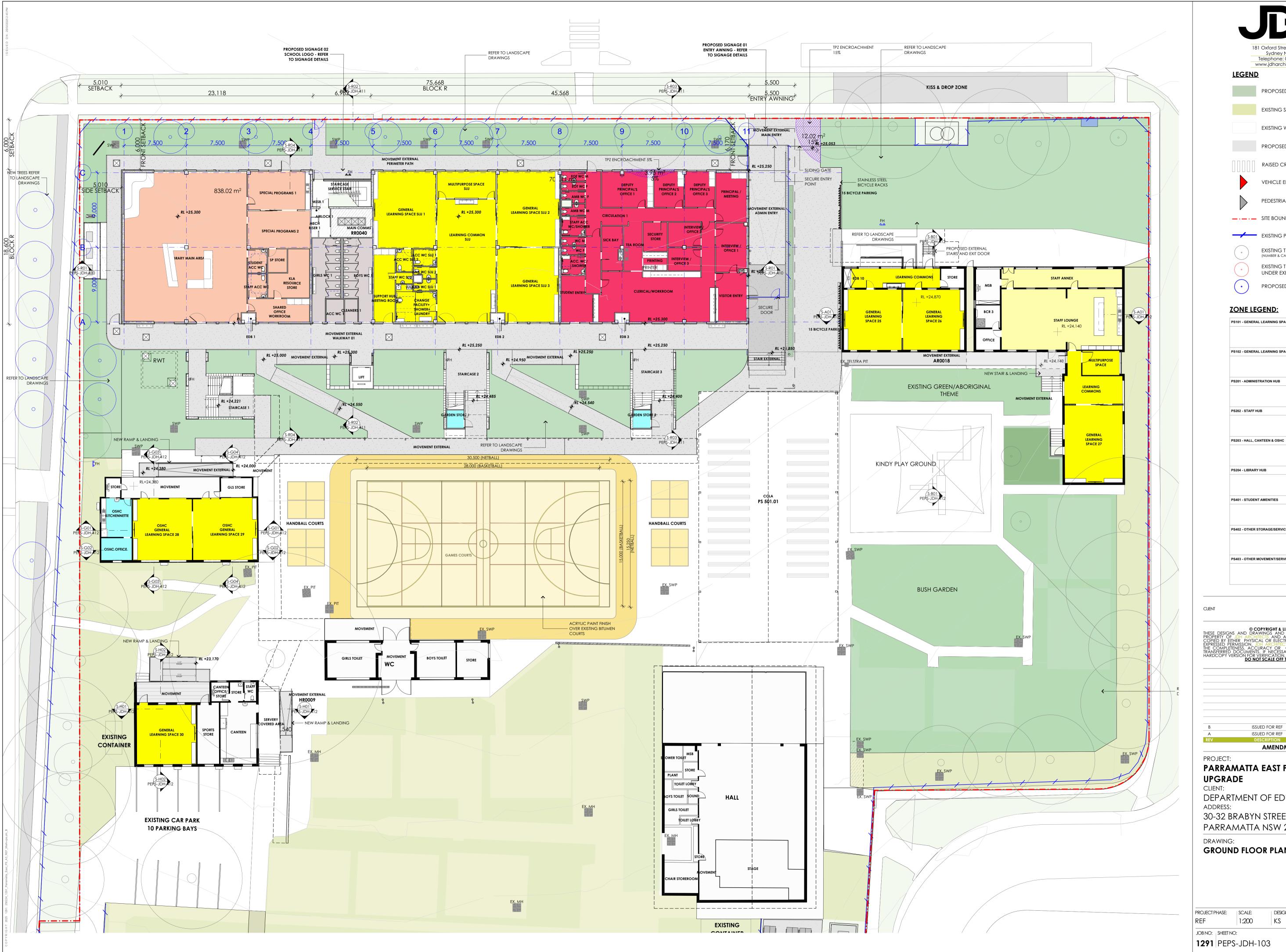


	ARC HI TEC TS.
	181 Oxford Street, Darlinghurst Sydney NSW 2010 Telephone: 02 9281 8697 www.jdharchitects.com.au
<u>LEGEND</u>	
	EXISTING BUILDING/STRUCTURE
	PROPOSED BUILDING
	REFURBISHMENT ACTIVITY
	DEMOUNTABLE
	To be demolished/removed
	EXISTING AWNING/ COVERED WALKWAY
	PROPOSED AWNING/ COVERED WALKWAY
	PROPOSED SOFT SOIL
	EXISTING SOFT SOIL
	EXISTING WALKWAY
	PROPOSED FOOTPATH/DRIVEWAY
	EXISTING KISS AND DROP AREA
	PROPOSED KISS AND DROP AREA
	CUT/FILL
	RAISED CROSSING
	VEHICLE ENTRY POINT
$\triangleright$	PEDESTRIAN ENTRY POINT
	SITE BOUNDARY
<b>—</b>	EXISTING PALISADE FENCE
•	EXISTING TREE TO BE RETAINED (NUMBER & CATEGORY REFER TO ARBORIST)
•	EXISTING TREE TO BE DEMOLISHED UNDER EXEMPT DEVELOPMENT
$\odot$	PROPOSED TREE
$\sim$	TREE PROTECTION ZONE
<u> </u>	STRUCTURAL ROOT ZONE
CODIED BY EITLIED DI	© COPYRIGHT & LIABILITY NOTICE DRAWINGS AND THE COPYRIGHT THEREOF ARE THE RCHITECTS AND ARE NOT TO BE USED, RETAINED OR 4YSICAL OR ELECTRONIC MEANS WITHOUT WRITTEN OR N. JDH ARCHITECTS ACCEPTS NO RESPONSIBILITY FOR ACCURACY OR COMPATIBILITY OF ELECTRONICALLY MENTS. IF NECESSARY, RECIPIENTS SHOULD REQUEST A FOR VERIFICATION. O NOT SCALE OFF THESE DRAWINGS
A	ISSUED FOR REF 25/02/2025 KS
UPGRADE CLIENT: DEPARTME ADDRESS:	AMENDMENTS
PARRAMA DRAWING:	BYN STREET NORTH ITA NSW 2150 AUS
	N
DJECTPHASE: SCA	
F 1:50 B NO: SHEET NO: 291 PEPS-JD	REVISION:





	181 Oxford Street, Darlinghurst Sydney NSW 2010
	Telephone: 02 9281 8697 www.jdharchitects.com.au
LEGEND	
	EXISTING BUILDING/STRUCTURE
	PROPOSED BUILDING
	REFURBISHMENT ACTIVITY
	DEMOUNTABLE
	TO BE DEMOLISHED/REMOVED
	EXISTING AWNING/
	COVERED WALKWAY PROPOSED AWNING/
	PROPOSED SOFT SOIL
	EXISTING SOFT SOIL
	EXISTING WALKWAY
	PROPOSED FOOTPATH/DRIVEWAY
	EXISTING KISS AND DROP AREA
	PROPOSED KISS AND DROP AREA
	CUT/FILL
	RAISED CROSSING
	VEHICLE ENTRY POINT
	PEDESTRIAN ENTRY POINT
_·	SITE BOUNDARY
	EXISTING PALISADE FENCE
•	EXISTING TREE TO BE RETAINED (NUMBER & CATEGORY REFER TO ARBORIST)
•	EXISTING TREE TO BE DEMOLISHED UNDER EXEMPT DEVELOPMENT
$\overline{\mathbf{\cdot}}$	PROPOSED TREE
$\bigcirc$	TREE PROTECTION ZONE
$\bigcirc$	STRUCTURAL ROOT ZONE
	© COPYRIGHT & LIABILITY NOTICE DRAWINGS AND THE COPYRIGHT THEREOF ARE THE CONTENTS AND THE COPYRIGHT THEREOF ARE THE DECUTED TO DE USED DEFINIED OF
EXPRESSED PERMISSIC THE COMPLETENESS,	HYSICAL OP ELECTRONIC MEANS WITHOUT WRITTEN OP
EXPRESSED FERMISSIC THE COMPLETENESS, TRANSFERRED DOCU HARDCOPY VERSION	
	HYSICAL OP ELECTRONIC MEANS WITHOUT WRITTEN OP
	HYSICAL OP ELECTRONIC MEANS WITHOUT WRITTEN OP
EXPRESSED PERMISSIC THE COMPLETENESS, TRANSFERRED DOCU HARDCOPY VERSION	HYSICAL OP ELECTRONIC MEANS WITHOUT WRITTEN OP
EXPRESSED PERMISSIC TRANSFERRED DOCUL HARDCOPY VERSION B A REV PROJECT: PARRAMAI UPGRADE CLIENT: DEPARTME ADDRESS: 30-32 BRAE PARRAMA	HYSICAL OR ELECTRONIC MEANS WITHOUT WRITTEN OR DN. JOH ARCHITECTS ACCEPTS NO RESPONSIBILTY FOR ACCURACY OR COMPATIBILITY OF ELECTRONICALLY WENTS. IF NECESSARY, RECIPIENTS SHOULD REQUEST A FOR VERIFICATION. DO NOT SCALE OFF THESE DRAWINGS
EXPRESSED PERMISSIC THE COMPLETENESS, TRANSFERRED DOCUL HARDCOPY VERSION B B A REV PROJECT: PARRAMAI UPGRADE CLIENT: DEPARTME ADDRESS: 30-32 BRAE PARRAMA DRAWING:	HYSICAL OR ELECTRONIC MEANS WITHOUT WRITTEN OR N. JOH ARCHITECTS ACCEPTS NO RESPONSIBILTY FOR ACCURACY OR COMPATIBILITY OF ELECTRONICALLY WENTS. IF NECESSARY, RECIPIENTS SHOULD REQUEST A FOR VERIFICATION. DO NOT SCALE OFF THESE DRAWINGS ISSUED FOR REF 25/02/2025 KS ISSUED FOR REF 29/01/2025 KS DESCRIPTION DATE INIT. AMENDMENTS TTA EAST PUBLIC SCHOOL - INT OF EDUCATION (DOE) BYN STREET NORTH
EXPRESSED PERMISSIC TRANSFERRED DOCUL HARDCOPY VERSION B A REV PROJECT: PARRAMAT UPGRADE CLIENT: DEPARTME ADDRESS: 30-32 BRAE PARRAMA DRAWING: DEMOLITIO	HYSICAL OR ELECTRONIC MEANS WITHOUT WRITTEN OR ACCURACY OR COMPATIBILITY OF ELECTRONICALLY MENTS. IF NECESSARY, RECIPIENTS SHOULD REQUEST A FOR VERIFICATION FOR VERIFICATION FOR VERIFICATION RECIPIENTS SHOULD REQUEST A FOR VERIFICATION RECIPIENTS SHOULD REQUEST A FOR VERIFICATION RECIPIENTS SHOULD REQUEST A FOR VERIFICATION DATE INIT AMENDMENTS TA EAST PUBLIC SCHOOL - INT OF EDUCATION (DOE) SYN STREET NORTH TTA NSW 2150 AUS N GROUND FLOOR PLAN N GROUND FLOOR PLAN



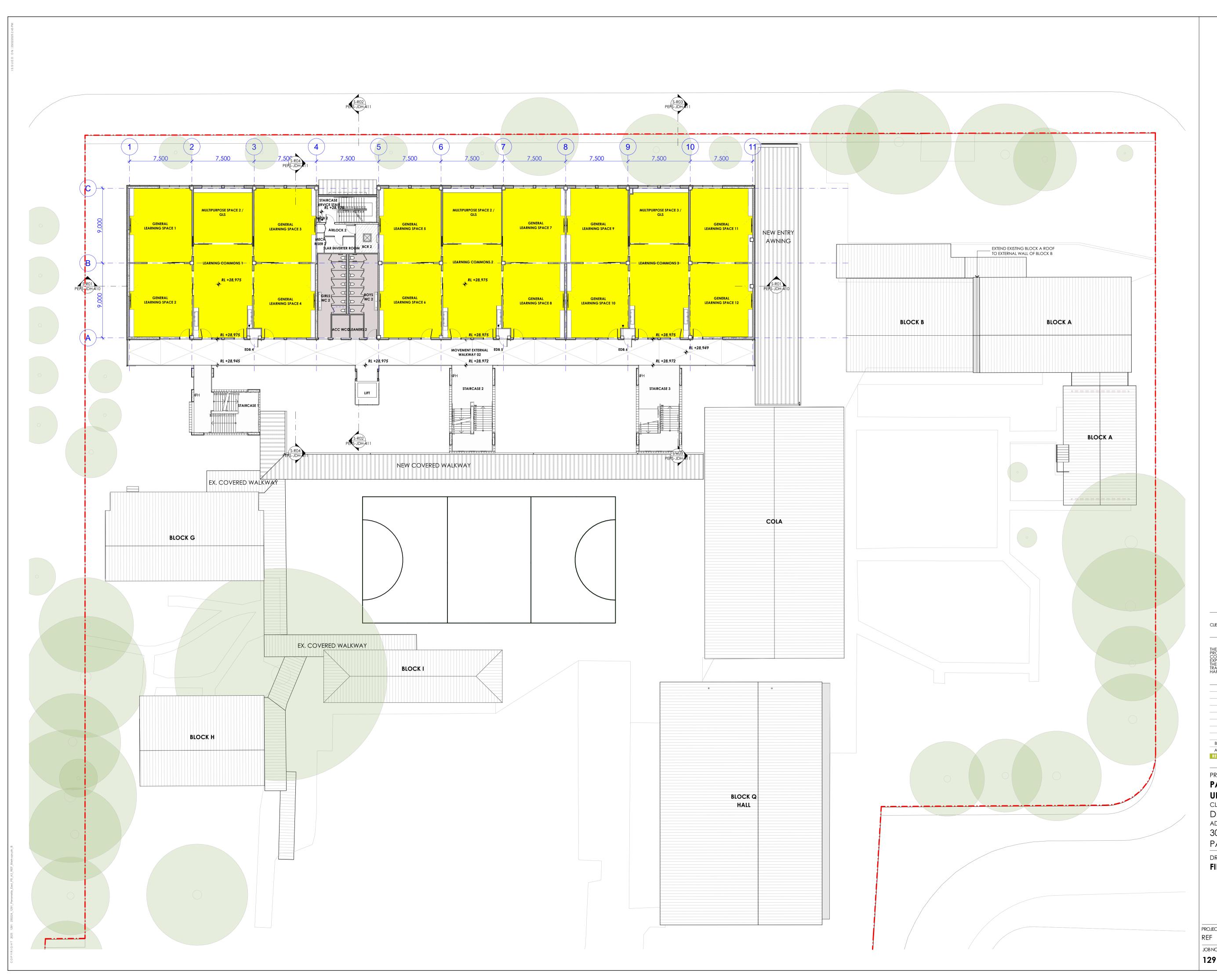
		D		с
		Oxford Street, Sydney NSW Telephone: 02 S ww.jdharchited	/ 2010 9281 8697	
	<u>LEGEND</u>			
		PROPOSED S		
		EXISTING SOF		
		EXISTING WA	LKWAY	
		PROPOSED F	OOTPATH/D	RIVEWAY
		RAISED CROS	SSING	
		VEHICLE ENTR	RY POINT	
		PEDESTRIAN E	ENTRY POINT	
		SITE BOUNDA	RY	
	<u> </u>	EXISTING PAL	ISADE FENC	E
	• • • • • • • • • • • • • • • • • • •	EXISTING TREE (NUMBER & CATEG	ORY REFER TO AF	RBORIST)
	•	EXISTING TREE UNDER EXEM		
	$(\cdot)$	PROPOSED T	REE	
<u>Z</u>	ONE LEC	<u>GEND:</u>		
F	PS101 - GENERAL	LEARNING SPACES	HUB	
				-
F	PS102 - GENERAL	LEARNING SPACES		-
F	PS201 - ADMINIST	RATION HUB		-
F	PS202 - STAFF HU	B		-
F	PS203 - HALL, CA	NTEEN & OSHC		-
	PS204 - LIBRARY	HUB		-
ſ				-
F	PS401 - STUDENT	AMENITIES		
F	PS402 - OTHER ST	TORAGE/SERVICES		-
				-
F	PS403 - OTHER M	OVEMENT/SERVICES		-
			GOVERNMENT	R <sup>E</sup>
	IS AND DRAN JDH ARCHIT THER PHYSIC/ RMISSION. JD ENESS, ACCL DOCUMENTS ENSION FOR V		E COPYRIGHT NOT TO BE I NIC MEANS W ACCEPTS NO MPATIBILITY C RECIPIENTS S	THEREOF ARE THE JSED, RETAINED OR RESPONSIBILTY FOR OF ELECTRONICALLY HOULD REQUEST A
		ED FOR REF		25/02/2025 KS
	ISSU	ED FOR REF		29/01/2025         KS           DATE         INIT.
FRA NT: PAR RESS:	<b>de</b> Tment	AMENDME EAST PU OF EDU(	BLIC SO	. ,
RRA WING	MATTA 	NSW 21	50 AUS	
				N
IASE:	SCALE: 1:200	designed KS	)/DRAWN: CI	HECKED:   SHEET SIZE:

**REVISION:** 

В



ARC
181 Oxford Street, Darlinghurst Sydney NSW 2010
Telephone: 02 9281 8697 www.jdharchitects.com.au
PROPOSED SOFT SOIL
EXISTING SOFT SOIL
EXISTING WALKWAY
VEHICLE ENTRY POINT
SITE BOUNDARY
EXISTING PALISADE FENCE
(NUMBER & CATEGORY REFER TO ARBORIST)
PROPOSED TREE
ZONE LEGEND:
PS101 - GENERAL LEARNING SPACES HUB
PS102 - GENERAL LEARNING SPACES (SUPPORT HUB)
PS201 - ADMINISTRATION HUB
PS202 - STAFF HUB
PS203 - HALL, CANTEEN & OSHC
PS204 - LIBRARY HUB
PS401 - STUDENT AMENITIES
PS402 - OTHER STORAGE/SERVICES
PS403 - OTHER MOVEMENT/SERVICES
THESE DESIGNS AND DRAWINGS AND THE COPYRIGHT THEREOF ARE THE PROPERTY OF JDH ARCHITECTS AND ARE NOT TO BE USED, RETAINED OR COPIED BY EITHER PHYSICAL OR ELECTRONIC MEANS WITHOUT WRITTEN OR EXPRESSED PERMISSION. JDH ARCHITECTS ACCEPTS NO RESPONSIBILTY FOR THE COMPLETENESS, ACCURACY OR COMPATIBILITY OF ELECTRONICALLY TRANSFERRED DOCUMENTS. IF NECESSARY, RECIPIENTS SHOULD REQUEST A HARDCOPY VERSION FOR VERIFICATION.
TRANSFERRED DOCUMENTS. IF NECESSARY, RECIPIENTS SHOULD REQUEST A HARDCOPY VERSION FOR VERIFICATION. <u>DO NOT SCALE OFF THESE DRAWINGS</u>
21/10/2024
B         ISSUED FOR REF         25/02/2025         KS           A         ISSUED FOR REF         29/01/2025         KS
REV DESCRIPTION DATE INIT. AMENDMENTS
PROJECT: PARRAMATTA EAST PUBLIC SCHOOL -
UPGRADE CLIENT:
DEPARTMENT OF EDUCATION (DOE)
30-32 BRABYN STREET NORTH
PARRAMATTA NSW 2150 AUS
GROUND FLOOR PLAN SHEET 2
Ν
PROJECT PHASE:SCALE:DESIGNED/DRAWN:CHECKED:SHEET SIZE:REF1:200KSJTA 1
JOBNO: SHEETNO:
 <b>1291</b> PEPSO-JDH-104 B





181 Oxford Street, Darlinghurst Sydney NSW 2010 Telephone: 02 9281 8697 www.jdharchitects.com.au

ZONE LEGEND:

**PS201 - ADMINISTRATION HUB** 

PS101 - GENERAL LEARNING SPACES HUB

PS102 - GENERAL LEARNING SPACES (SUPPORT HUB)





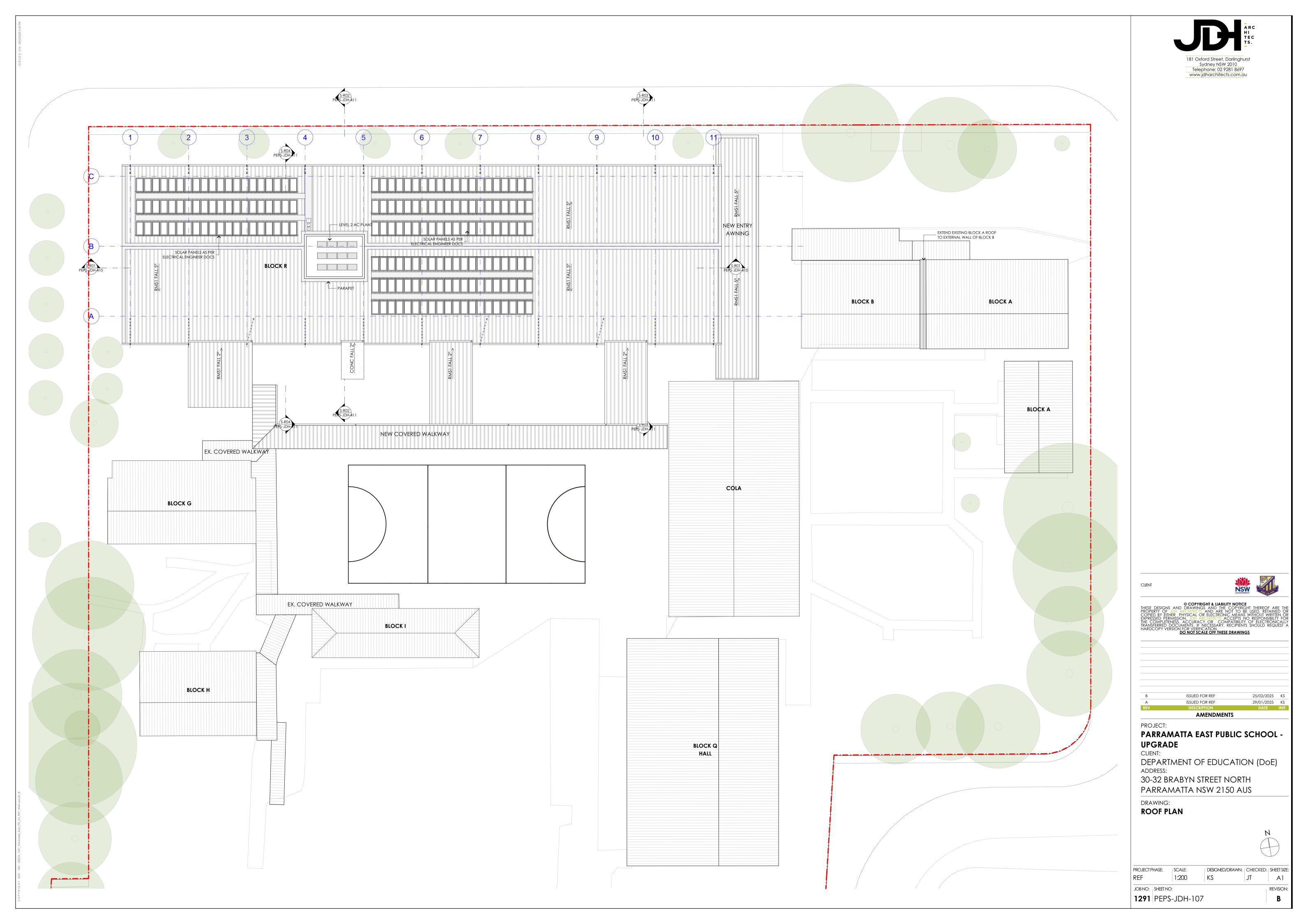


ZONE LEGEND:

**PS201 - ADMINISTRATION HUB** 

PS101 - GENERAL LEARNING SPACES HUB

PS102 - GENERAL LEARNING SPACES (SUPPORT HUB)

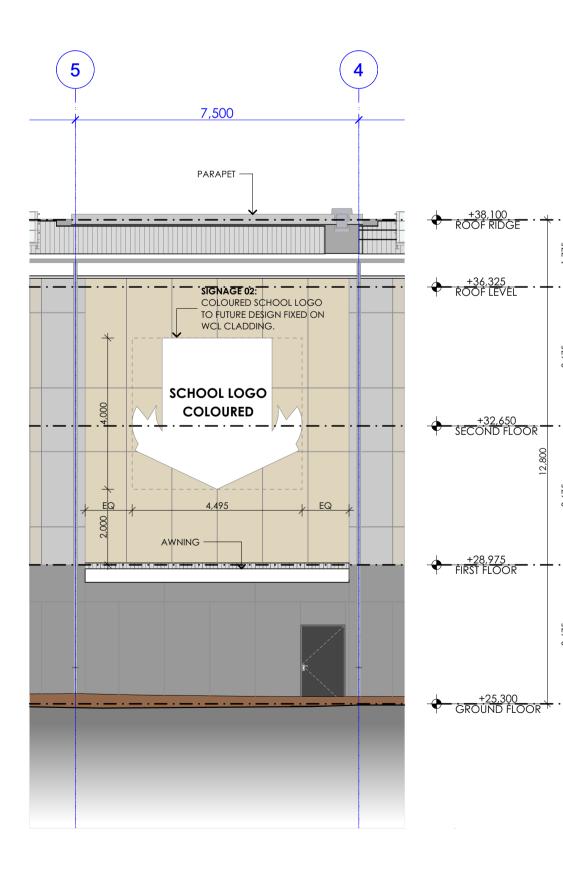


(11) • == • == • SIGNAGE 01: **3D LETTERING** ALUMINIUM POWDERCOATED FIXED ON FASCIA \_ · \_ · \_ · \_ · \_ · \_ · \_ 5,040 NAGGANGBI - RAKED FC SOFFIT ---- |- |-+++ |- |==++ |- |==++ |- |==++ |- |==++



SIGNAGE 01 - ENTRY AWNING SCALE1:100

BLOCK R - NORTH ELEVATION SCALE1:100










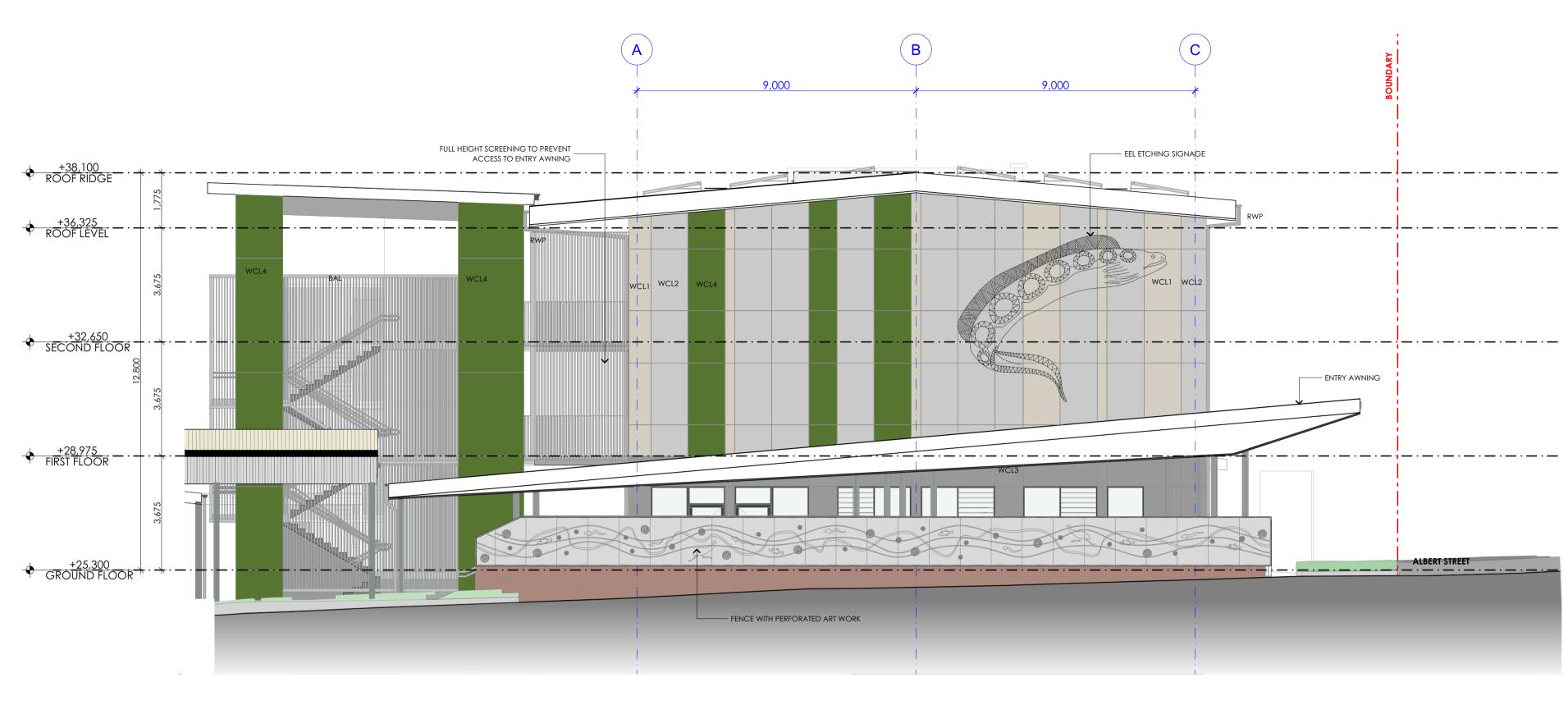


#### **BLOCK R - SOUTH ELEVATION** SCALE1:100

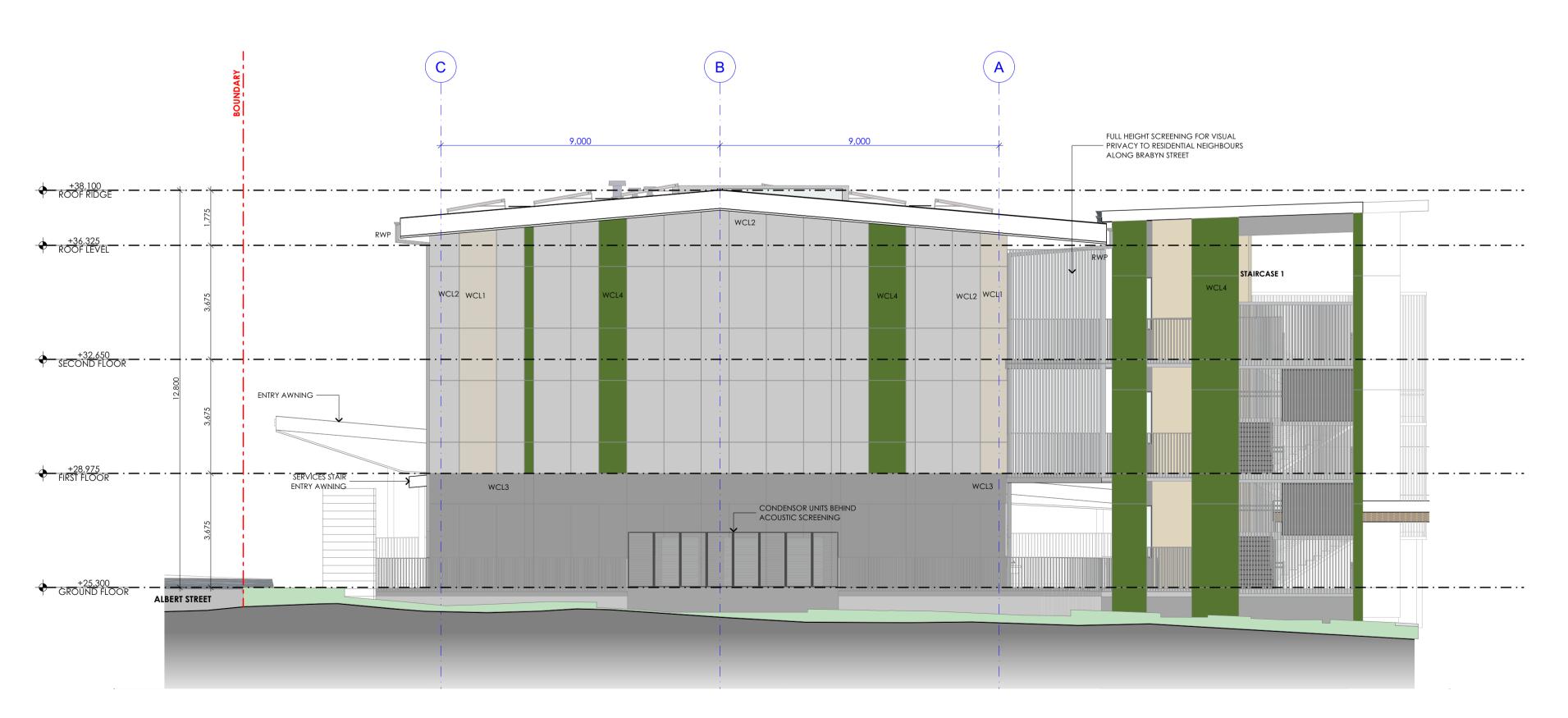


BLOCK R - SOUTH ELEVATION SCALE1:100









## BLOCK R - WEST ELEVATION SCALE1:100

SUGGESTED COLOUR HOG BRISTLE

WCL 1

PRE-FINISHED FIBRE CEMENT SHEETING

WCL 2



PRE-FINISHED FIBRE CEMENT SHEETING SUGGESTED COLOUR ASH

PRE-FINISHED FIBRE CEMENT SHEETING


SUGGESTED COLOUR LUNAR

WCL 4 PRE-FINISHED FIBRE CEMENT SHEETING SUGGESTED COLOUR GREEN

WCL 5

PRE-FINISHED FIBRE CEMENT SHEETING SUGGESTED COLOUR BEIGE

CONC



CONCRETE

	www.jdharchitects.c	10 8697 :om.au	
CLIENT			1
	© COPYRIGHT & LIABILITY D DRAWINGS AND THE CO ARCHITECTS AND ARE NOT PHYSICAL OR ELECTRONIC / ON IDA APCHITECTS	NOTICE DPYRIGHT THEREOF TO BE USED, RETA MEANS WITHOUT WE PETS NO DESCONSI	
	© COPYRIGHT & LIABILITY D DRAWINGS AND THE CO ARCHITECTS AND ARE NOT PHYSICAL OR ELECTRONIC / ON. JDH ARCHITECTS ACO ACCURACY OR COMPA JMENTS. IF NECESSARY, REG JFOR VERIFICATION. DO NOT SCALE OFF THESE DI	NOTICE PYRIGHT THEREOF TO BE USED, RETA MEANS WITHOUT WH EPTS NO RESPONSI TIBILITY OF ELECTRO CIPIENTS SHOULD RE EXEMINGS	ARE NINED RITTEN BILITY COULS
	© COPYRIGHT & LIABILITY D DRAWINGS AND THE CO ARCHITECTS AND ARE NOT PHYSICAL OR ELECTRONIC / ON. JDH ARCHITECTS ACC ACCURACY OR COMPA JMENTS. IF NECESSARY, REG I FOR VERIFICATION. DO NOT SCALE OFF THESE DI	NOTICE DPYRIGHT THEREOF TO BE USED, RETA WEANS WITHOUT RETA PTS NO RESPONSI TIBILITY OF ELECTRO CIPIENTS SHOULD RE EAWINGS	ARE NINED SILTY JUNICA EQUES
	© COPYRIGHT & LIABILITY D DRAWINGS AND THE CO ARCHITECTS AND ARE NOT HYSICAL OR ELECTRONIC ON. JDH ARCHITECTS ACC ACCURACY OR COMPA JMENTS. IF NECESSARY, REC IFOR VERIFICATION. DO NOT SCALE OFF THESE DI	NOTICE DPYRIGHT THEREOF TO BE USED, RETA MEANS WITHOUT WH EPTS NO RESPONSI TIBILITY OF ELECTRO CIPIENTS SHOULD RE RAWINGS	ARE NINED RITTEN DINICA EQUES
	© COPYRIGHT & LIABILITY D DRAWINGS AND ATHE CO ARCHITECTS AND ARE NOT PHYSICAL OR ELECTRONIC / ON. JDH ARCHITECTS ACC ACCURACY OR COMPA IMENTS. IF NECESSARY, REC I FOR VERIFICATION. DO NOT SCALE OFF THESE DI	NOTICE DPYRIGHT THEREOF TO BE USED, RETA WEANS WITHOUT WE PTS NO RESPONSI TIBILITY OF ELECTRON SHOULD RE RAWINGS	ARE NINED RITTEN BILTY EQUES
	© COPYRIGHT & LIABILITY D DRAWINGS AND THE CO ARCHITECTS AND ARE NOT PHYSICAL OR ELECTRONIC IN. JDH ARCHITECTS ACC ACCURACY OR COMPA JMENTS. IF NECESSARY, REC IFOR VERIFICATION. DO NOT SCALE OFF THESE DI ISSUED FOR REF ISSUED FOR REF ISSUED FOR REF DESCRIPTION	CONTICE CONTINUE CON	25

DRAWING:

PROJECT PHASE: SCALE:

1291 PEPS-JDH-403

JOB NO: | SHEET NO:

REF

**ELEVATION SHEET 3** 

1:100

KS

Ν

A1

**REVISION:** 

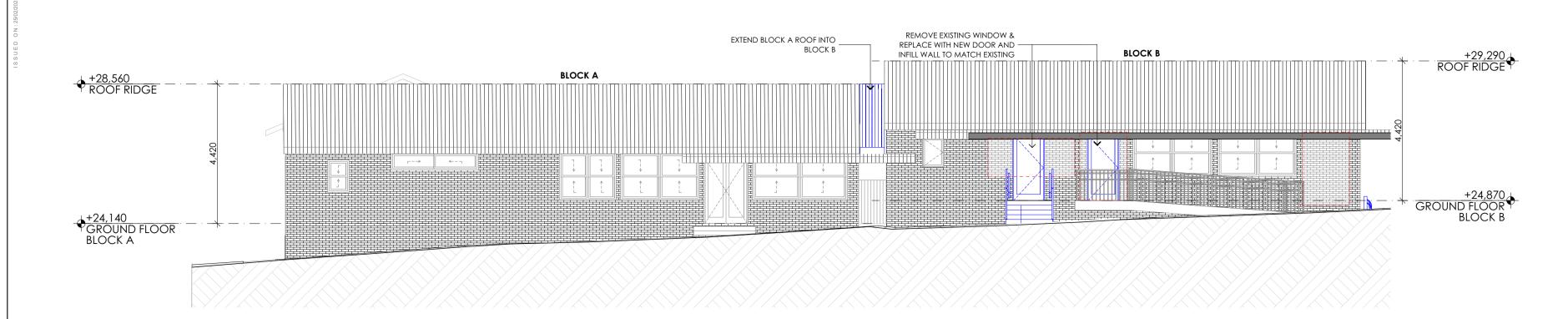
В

| DESIGNED/DRAWN: | CHECKED: | SHEET SIZE:

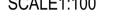
JT

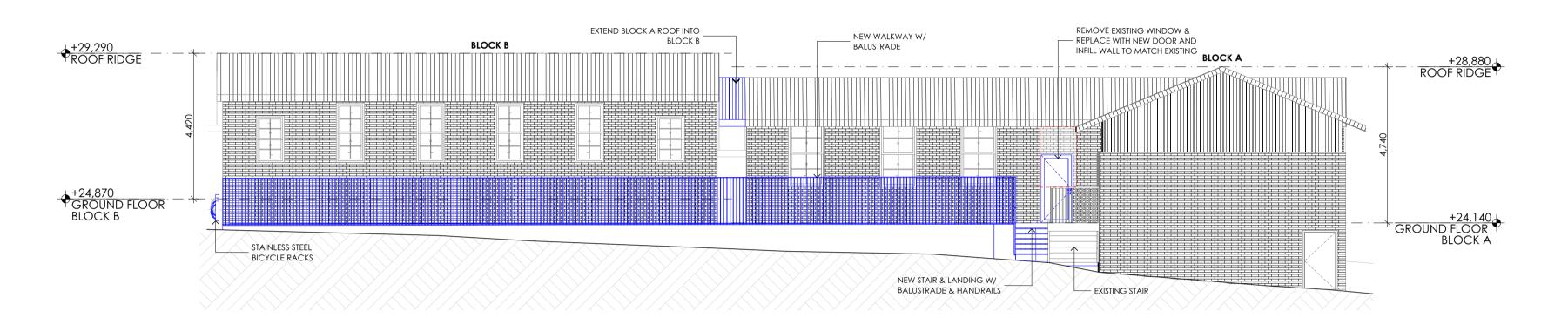
WCL 3



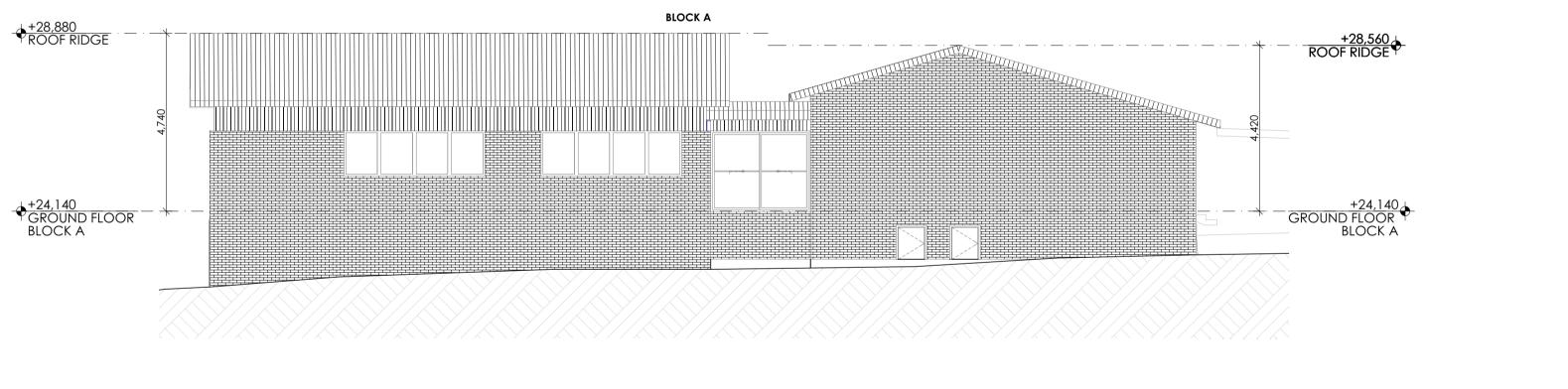


#### E-A01 BLOCK A - NORTH ELEVATION SCALE1:100

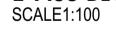


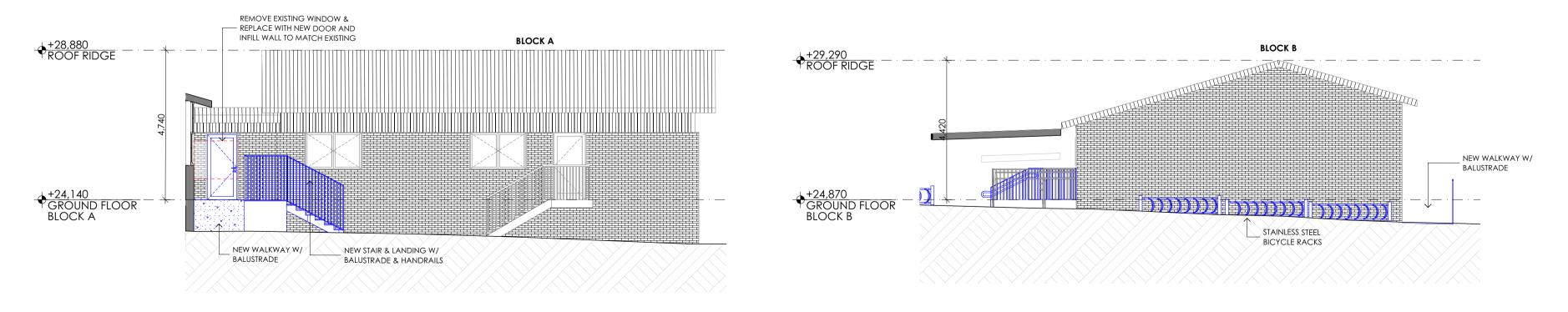


#### E-A02 BLOCK A - SOUTH ELEVATION SCALE1:100




#### E-A03 BLOCK A - EAST ELEVATION

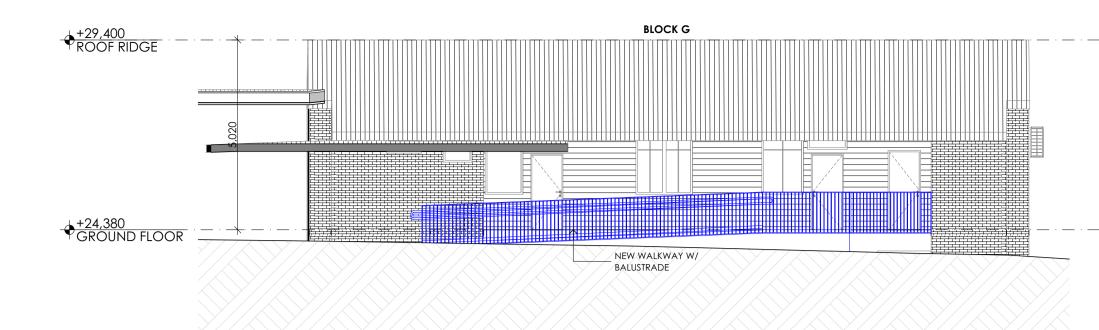




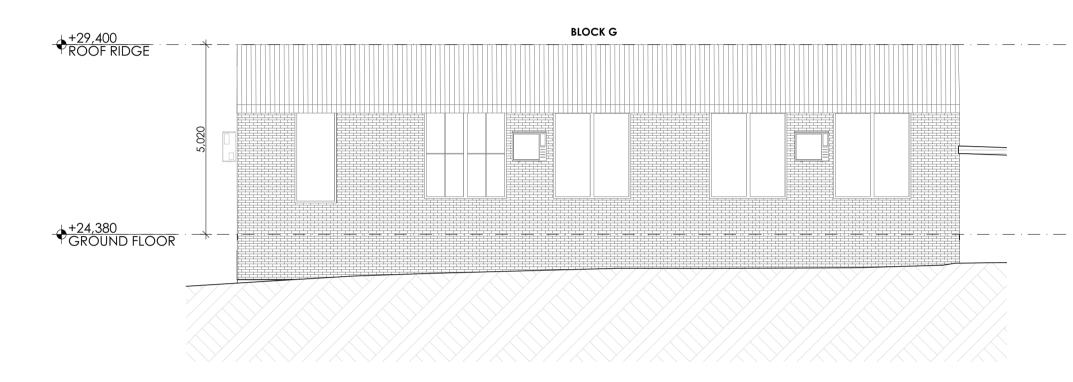
### E-A04 BLOCK A - WEST ELEVATION SCALE1:100

E-A04 BLOCK B - WEST ELEVATION SCALE1:100

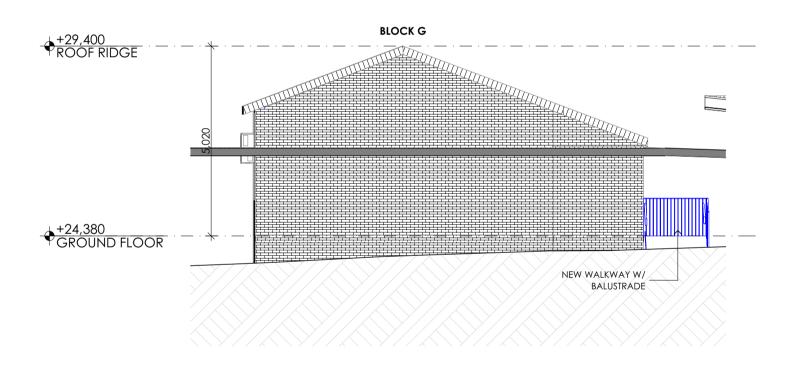




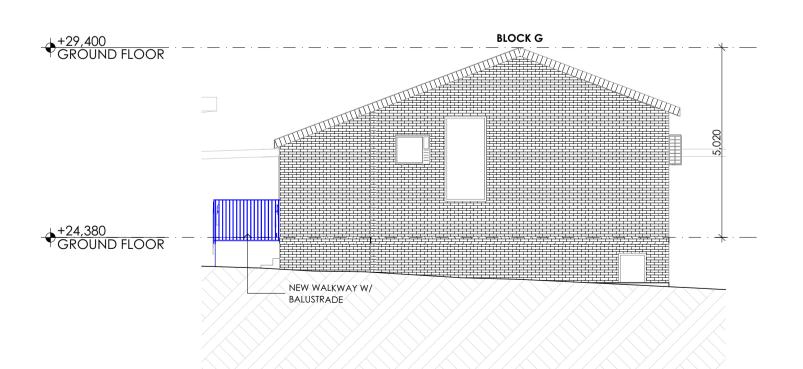
### E-G01 BLOCK G - NORTH ELEVATION SCALE1:100



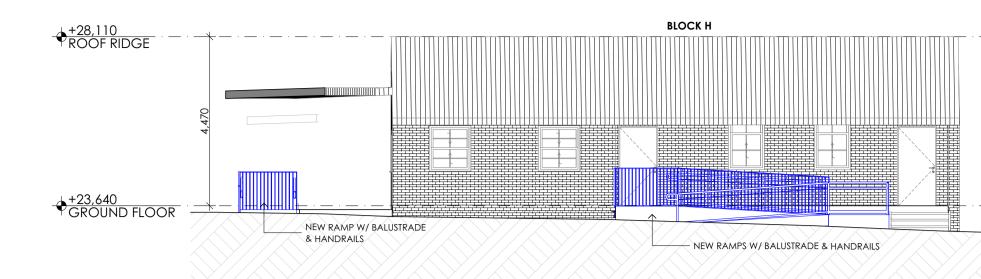
# E-G02 BLOCK G - SOUTH ELEVATION SCALE1:100



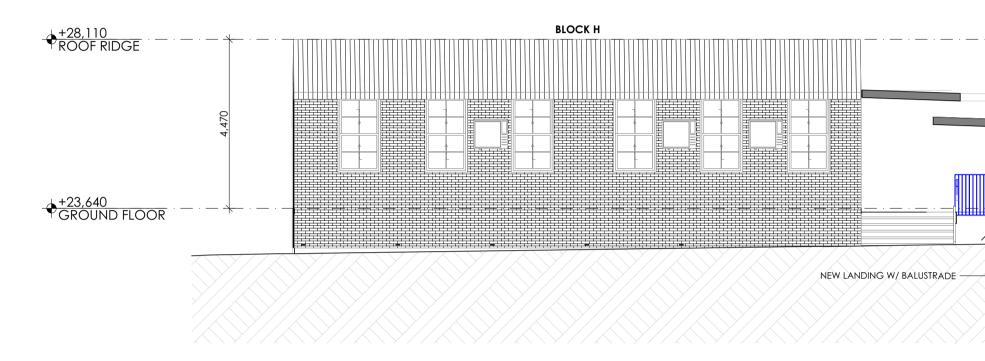
# E-G03 BLOCK G - EAST ELEVATION SCALE1:100



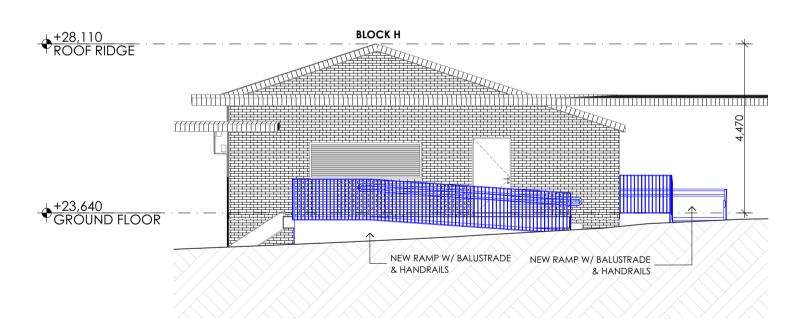
## E-G04 BLOCK G - WEST ELEVATION SCALE1:100



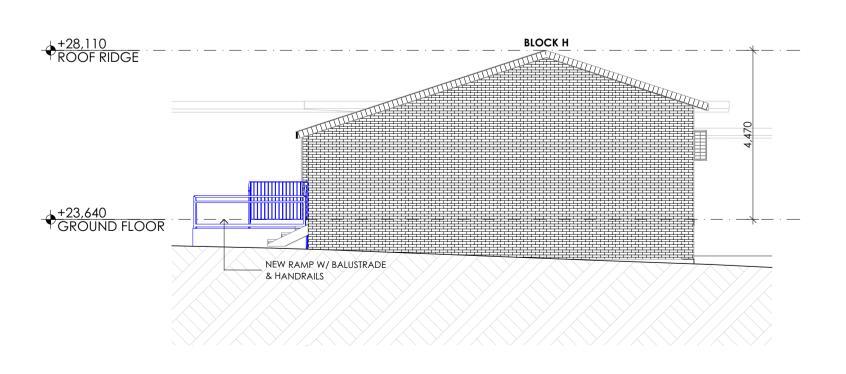




### E-H02 BLOCK H - SOUTH ELEVATION SCALE1:100



## E-H03 BLOCK H - EAST ELEVATION SCALE1:100

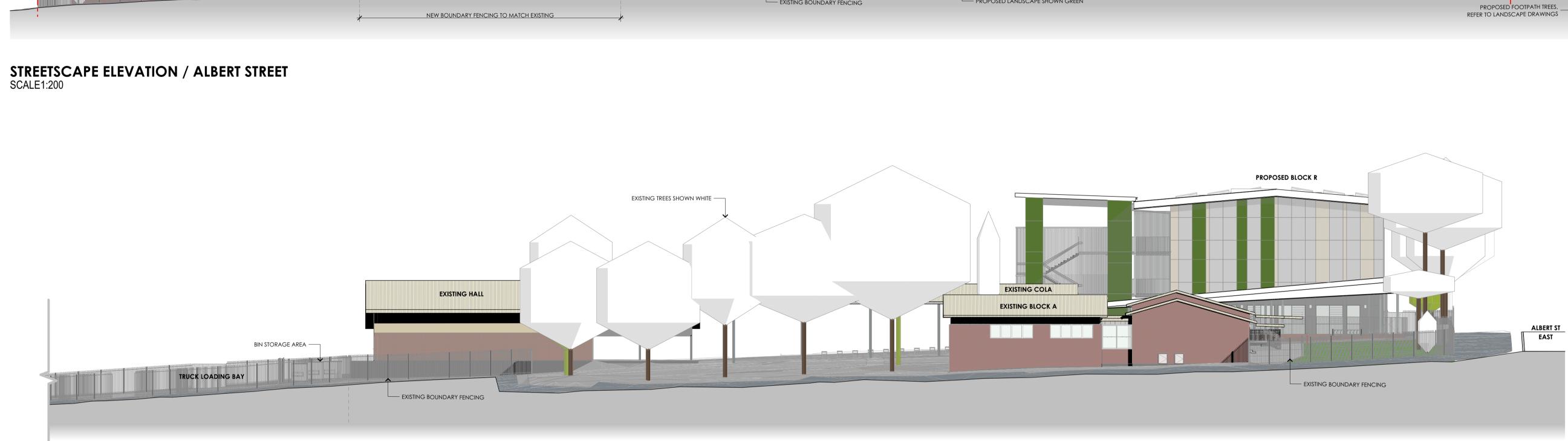


## E-H04 BLOCK H - WEST ELEVATION SCALE1:100

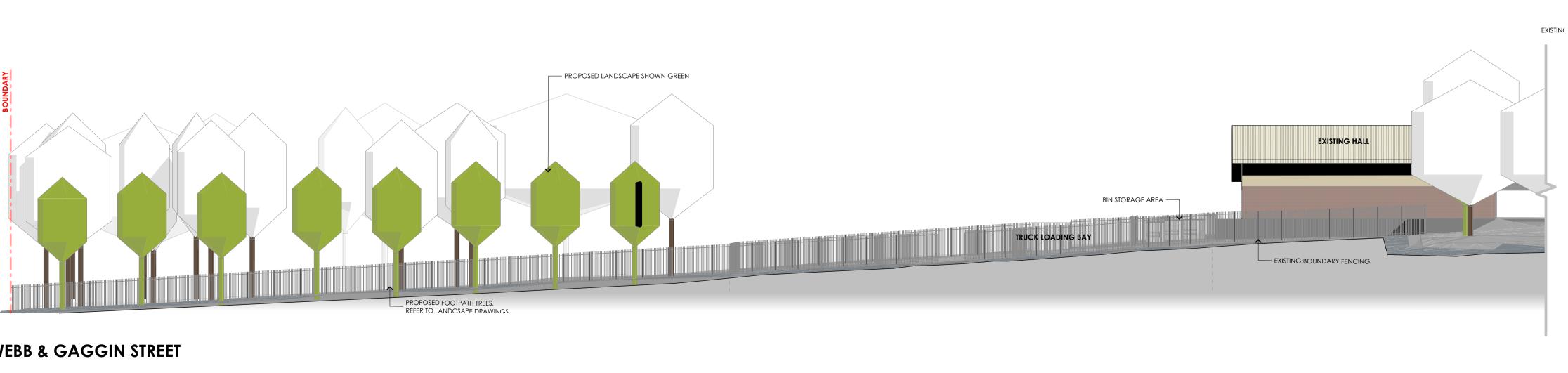
	181 Oxford Street, Darlinghurst         Sydney NSW 2010         Telephone: 02 9281 8697         www.jdharchitects.com.au
	<b>NOTE:</b> BLUE LINE WORK DENOTES NEW WORK TO EXISTING BUILDINGS ().
· ·	
· ·	
	© COPYRIGHT & LIABILITY NOTICE THESE DESIGNS AND DRAWINGS AND THE COPYRIGHT THEREOF ARE THE PROPERTY OF JDH ARCHITECTS AND ARE NOT TO BE USED, RETAINED OR COPIED BY EITHER PHYSICAL OR ELECTRONIC MEANS WITHOUT WRITEN OR EXPRESSED PERMISSION. JDH ARCHITECTS ACCEPTS NO RESPONSIBILTY FOR THE COMPLETENESS, ACCURACY OR COMPATIBILITY OF ELECTRONICALLY TRANSFERRED DOCUMENTS. IF NECESSARY, RECIPIENTS SHOULD REQUEST A HARDCOPY VERSION FOR VERIFICATION. DO NOT SCALE OFF THESE DRAWINGS
	B ISSUED FOR REF 25/02/2025 KS
	A ISSUED FOR REF 29/01/2025 KS REV DESCRIPTION DATE INIT. AMENDMENTS
	PROJECT: PARRAMATTA EAST PUBLIC SCHOOL - UPGRADE CLIENT: DEPARTMENT OF EDUCATION (DOE) ADDRESS: 30-32 BRABYN STREET NORTH PARRAMATTA NSW 2150 AUS DRAWING: ELEVATION SHEET 5
	N
	PROJECT PHASE:       SCALE:       DESIGNED/DRAWN:       CHECKED:       SHEET SIZE         REF       1:100       KS       JT       A1         JOB NO:       SHEET NO:       REVISION:       REVISION: <b>1291</b> PEPS-JDH-405       B

	Telephone:	eet, Darlinghu NSW 2010 02 9281 8697 hitects.com.au		
	UE LINE WORK [			< label{eq:started_startes_started_startes
'O EXISTI	NG BUILDINGS	[]	).	
CLIENT				
HESE DESIGN ROPERTY OF COPIED BY EI XPRESSED PE HE COMPLEI RANSFERRED JARDCOPY VI	© COPYRIGHT & I IS AND DRAWINGS AND JDH ARCHITECTS AND IHER PHYSICAL OR ELEC RMISSION. JDH ARCHITE ENESS, ACCURACY OR DOCUMENTS. IF NECESS ERSION FOR VERIFICATION <u>DO NOT SCALE OFF</u>	) THE COPYRIC ARE NOT TO B TRONIC MEANS	GHT THEREOF ARE E USED, RETAINED WITHOUT WRITTEI	THE DOR FOR ALLY ST A
B A REV	ISSUED FOR REF ISSUED FOR REF DESCRIPTION		25/02/2025 29/01/2025 DATE	KS KS INIT.
PROJECT:	AMEND		SCHOOL	_
UPGRA Client:				
address: 30-32 B	RABYN STREE	et nort	Ή	
DRAWING	MATTA NSW	∠150 AL	5	
			N	
			$\left( + \right)$	





# STREETSCAPE ELEVATION / WEBB & GAGGIN STREET SCALE1:200




STREETSCAPE ELEVATION / WEBB & GAGGIN STREET SCALE1:200

PROPERTY O COPIED BY E EXPRESSED P THE COMPLE TRANSFERRED	© COPYRIGHT & LIABILITY NS AND DRAWINGS AND THE CO F JDH ARCHITECTS AND ARE NOT ITHER PHYSICAL OR ELECTRONIC / ERMISSION. JDH ARCHITECTS ACC TENESS, ACCURACY OR COMPA DOCUMENTS. IF NECESSARY, REC /ERSION FOR VERIFICATION. DO NOT SCALE OFF THESE DF	DPYRIGHT THEREOF A TO BE USED, RETAIN MEANS WITHOUT WRIT EPTS NO RESPONSIBIL TIBILITY OF ELECTRON CIPIENTS SHOULD REQ	
  B  A REV	ISSUED FOR REF ISSUED FOR REF DESCRIPTION	25/02/2025 29/01/2025 DATE	KS KS INIT
	AMENDMENTS		
address 30-32 E		ORTH	)
CLIENT: DEPAR ADDRESS 30-32 E PARRA DRAWING	RTMENT OF EDUCA BRABYN STREET NO MATTA NSW 2150	) AUS	)
CLIENT: DEPAR ADDRESS 30-32 E PARRA DRAWING	RTMENT OF EDUCA BRABYN STREET NO MATTA NSW 2150	) AUS	)
CLIENT: DEPAR ADDRESS 30-32 E PARRA DRAWING	RTMENT OF EDUCA BRABYN STREET NO MATTA NSW 2150	) AUS	

1291 PEPS-JDH-406

В





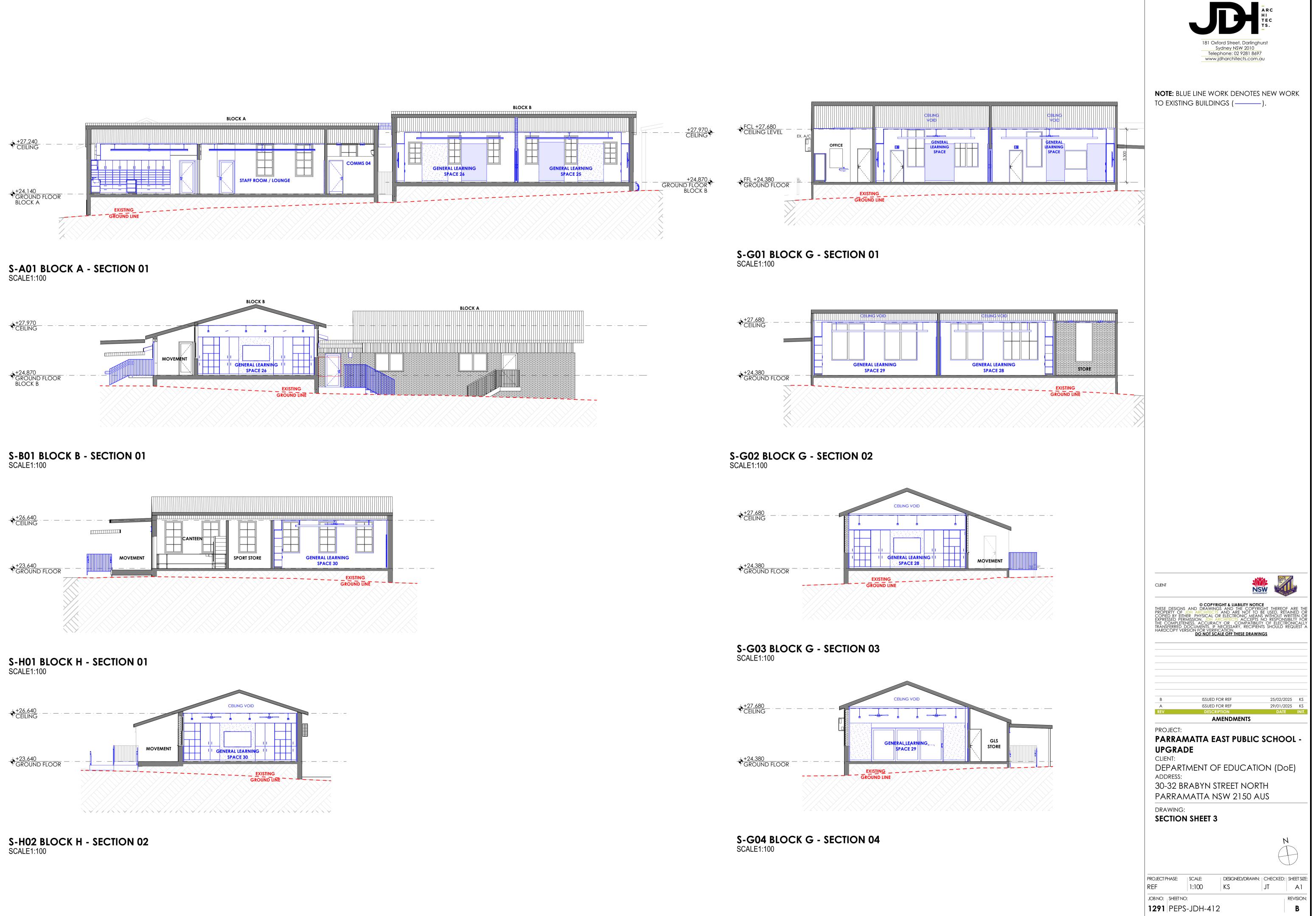


			REST
CLIENT THESE DESIGN PROPERTY OF	© COPYRIGHT IS AND DRAWINGS A JDH ARCHITECTS AN HER_ PHYSICAL OR EL	& LIABILITY NOTICE ND THE COPYRIGHT D ARE NOT TO BE U	THEREOF ARE T
EXPRESSED PE THE COMPLET TRANSFERRED HARDCOPY VI	REASTINGTON JOH ARCHI RMISSION: JOH ARCHI DOCUMENTS. IF NECL ERSION FOR VERIFICATI <u>DO NOT SCALE (</u>	TECTS ACCEPTS NO R COMPATIBILITY O SSARY, RECIPIENTS S ON. DFF THESE DRAWINGS	RESPONSIBILITY F F ELECTRONICAI HOULD REQUEST
B A REV	ISSUED FOR R ISSUED FOR R DESCRIPTIO	ef N	25/02/2025 K: 29/01/2025 K: DATE IN
A REV PROJECT:	ISSUED FOR R DESCRIPTIO AMEN	IDMENTS	29/01/2025 K: DATE INI
A REV PROJECT: <b>PARRA</b> <b>UPGRA</b> CLIENT: DEPAR ADDRESS:	ISSUED FOR R DESCRIPTIO AMEN MATTA EAS DE TMENT OF E	T PUBLIC SC	29/01/2025 K: DATE IN
A REV PROJECT: PARRA UPGRA CLIENT: DEPAR ADDRESS: 30-32 B PARRA DRAWING	ISSUED FOR R DESCRIPTIO AMEN MATTA EAS DE TMENT OF E RABYN STRI MATTA NSV	EET NORTH	29/01/2025 K: DATE IN CHOOL -
A REV PROJECT: PARRA UPGRA CLIENT: DEPAR ADDRESS: 30-32 B PARRA DRAWING	ISSUED FOR R DESCRIPTIO AMEN MATTA EAS DE TMENT OF E RABYN STRI MATTA NSV	EET NORTH	29/01/2025 K: DATE IN CHOOL -
PROJECT: PARRA UPGRA CLIENT: DEPAR ADDRESS: 30-32 B PARRA DRAWING	ISSUED FOR R DESCRIPTIO AMEN MATTA EAS DE TMENT OF E RABYN STRI MATTA NSV	ESIGNED/DRAWN:	29/01/2025 K DATE IN CHOOL - I (DOE)

181 Oxford Street, Darlinghurst Sydney NSW 2010 Telephone: 02 9281 8697 www.jdharchitects.com.au



		181 Oxford Street, Dai Sydney NSW 20 Telephone: 02 9281	10	
		www.jdharchitects.c	com.au	
- · · · · ·				
- ·   · · ·				_
· · · ·	CLIENT		OVERNMENT	_
LIFT	THESE DESIGNS	© COPYRIGHT & LIABILITY AND DRAWINGS AND THE CO DH ARCHITECTS AND ARE NO	<b>NOTICE</b> OPYRIGHT THEREOF ARE TI T TO BE USED, RETAINED (	HE
	COPIED BY EITHE EXPRESSED PERM THE COMPLETEN TRANSFERRED DI	AND DRAWINGS AND THE CO DH ARCHITECTS AND ARE NO ER PHYSICAL OR ELECTRONIC MISSION. JDH ARCHITECTS ACC OCUMENTS. IF NECESSARY, REG SION FOR VERIFICATION.	MEANS WITHOUT WRITTEN C CEPTS NO RESPONSIBILITY FO ATIBILITY OF ELECTRONICAL CIPIENTS SHOULD REQUEST	OR OR LY
		SION FOR VERIFICATION. DO NOT SCALE OFF THESE D	RAWINGS	A
<u>  </u> · · ·				Â
1				À 
				Â
				Â
		ISSUED FOR REF	25/02/2025 KS 29/01/2025 KS	
			29/01/2025 KS DATE INI	
	A REV PROJECT:	ISSUED FOR REF DESCRIPTION AMENDMENTS	29/01/2025 KS DATE INI S	
	A REV PROJECT: PARRAN UPGRAD	ISSUED FOR REF DESCRIPTION AMENDMENTS	29/01/2025 KS DATE INI S	
	A REV PROJECT: <b>PARRAM</b> <b>UPGRAD</b> CLIENT:	ISSUED FOR REF DESCRIPTION AMENDMENTS AATTA EAST PUBL DE	29/01/2025 KS DATE INI S	
	A REV PROJECT: <b>PARRAN</b> <b>UPGRAD</b> CLIENT: DEPARTA ADDRESS:	ISSUED FOR REF DESCRIPTION AMENDMENTS NATTA EAST PUBL DE MENT OF EDUCA	29/01/2025 KS DATE INT S LIC SCHOOL -	
$\times$ $\setminus$ $\setminus$ $Y$ / / $\land$ $\setminus$ $\uparrow$	A REV PROJECT: <b>PARRAN</b> <b>UPGRAD</b> CLIENT: DEPART ADDRESS: 30-32 BR	ISSUED FOR REF DESCRIPTION AMENDMENTS AATTA EAST PUBL DE	29/01/2025 KS DATE INT S LIC SCHOOL - ATION (DoE) ORTH	
$\times$ $\setminus$ $\setminus$ $Y$ / / $\land$ $\setminus$ $\uparrow$	PROJECT: PARRAN UPGRAD CLIENT: DEPART ADDRESS: 30-32 BR PARRAN DRAWING:	ISSUED FOR REF DESCRIPTION AMENDMENTS AATTA EAST PUBL DE MENT OF EDUCA CABYN STREET NO AATTA NSW 2150	29/01/2025 KS DATE INT S LIC SCHOOL - ATION (DoE) ORTH	
$- \land \land$	PROJECT: PARRAN UPGRAD CLIENT: DEPART ADDRESS: 30-32 BR PARRAN	ISSUED FOR REF DESCRIPTION AMENDMENTS AATTA EAST PUBL DE MENT OF EDUCA CABYN STREET NO AATTA NSW 2150	29/01/2025 KS DATE INT S LIC SCHOOL - ATION (DoE) ORTH	
$- \land \land$	PROJECT: PARRAN UPGRAD CLIENT: DEPART ADDRESS: 30-32 BR PARRAN DRAWING:	ISSUED FOR REF DESCRIPTION AMENDMENTS AATTA EAST PUBL DE MENT OF EDUCA CABYN STREET NO AATTA NSW 2150	29/01/2025 KS DATE INT S LIC SCHOOL - ATION (DoE) ORTH	
$- \land \land$	PROJECT: PARRAN UPGRAD CLIENT: DEPART ADDRESS: 30-32 BR PARRAN DRAWING:	ISSUED FOR REF DESCRIPTION AMENDMENTS AATTA EAST PUBL DE MENT OF EDUCA CABYN STREET NO AATTA NSW 2150	29/01/2025 KS DATE IN S LIC SCHOOL - ATION (DoE) ORTH D AUS	
$- \land \land$	PROJECT: PARRAN UPGRAD CLIENT: DEPART ADDRESS: 30-32 BR PARRAN DRAWING: SECTION	ISSUED FOR REF DESCRIPTION AMENDMENTS AATTA EAST PUBL DE MENT OF EDUCA ABYN STREET NO AATTA NSW 2150 SHEET 2	29/01/2025 KS DATE INT S LIC SCHOOL - ATION (DOE) ORTH D AUS	
$- \land \land$	PROJECT: PARRAM UPGRAD CLIENT: DEPART/ ADDRESS: 30-32 BR PARRAM DRAWING: SECTION	ISSUED FOR REF DESCRIPTION AMENDMENTS AATTA EAST PUBL DE MENT OF EDUCA CABYN STREET NO AATTA NSW 2150 SHEET 2 SCALE: DESIGNED/DR 1:100 KS	29/01/2025 KS DATE INT S IC SCHOOL - ATION (DOE) ORTH D AUS N AWN: CHECKED: SHEET SL AT	
$\times$ $\setminus$ $\setminus$ $Y$ / / $\land$ $\setminus$ $\uparrow$	PROJECT: PARRAM UPGRAD CLIENT: DEPART/ ADDRESS: 30-32 BR PARRAM DRAWING: SECTION	ISSUED FOR REF DESCRIPTION AMENDMENTS AATTA EAST PUBL DE MENT OF EDUCA ABYN STREET NO AATTA NSW 2150 SHEET 2 SHEET 2	29/01/2025 KS DATE INT S IC SCHOOL - ATION (DOE) ORTH D AUS	





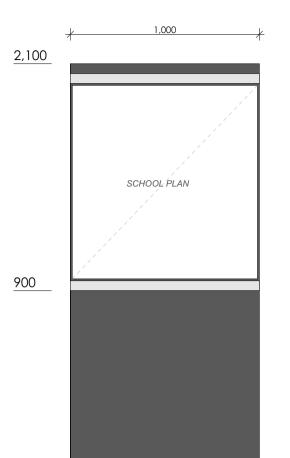
#### FENCING STRATEGY <u>F EQ F EQ F EQ</u> TYPE: FEN - 101 (\_\_\_\_\_) 2150mm high palisade fencing to external perimeter. SUPPLIER: TBC FINISH: TBC TYPE: FEN - 102 (\_\_\_\_\_) 2150mm metal perforated fence, artwork to be confirmed. Height to match adjacen SUPPLIER: TBC FINISH: TBC TYPE: FEN - 201 Single swing entry gate at main school entrance. SUPPLIER: TBC FINISH: TBC TYPE: FEN - 202 Sliding entry gate at main school entrance. Operated by electrionic card reader. SUPPLIER: TBC FINISH: TBC TYPE: FEN - 203 Entry gate, manually unlocked. SUPPLIER: TBC FINISH: TBC TYPE: FEN - 205 Double swing entry gate to waste collection area. Manually unlocked. SUPPLIER: TBC FINISH: TBC TYPE: FEN - 206 Double swing entry gate to car park. Operated by electrinic card readers and video SUPPLIER: TBC FINISH: TBC TYPE: FEN - 207 Perforated metal gate to match screening. SUPPLIER: TBC FINISH: TBC TYPE: FEN - 208 Double swing entry gate to car park. Manually unlocked. SUPPLIER: TBC FINISH: TBC TYPE: FEN - 209 Sliding gate to waste storage and collection area. Manually unlocked. SUPPLIER: TBC FINISH: TBC


<del>/</del>	181 Oxford Street, Darlinghurst Sydney NSW 2010 Telephone: 02 9281 8697 www.jdharchitects.com.au
palisade fence.	
ntercom.	
	© COPYRIGHT & LIABILITY NOTICE THESE DESIGNS AND DRAWINGS AND THE COPYRIGHT THEREOF ARE THE PROPERTY OF JDH ARCHITECTS AND ARE NOT TO BE USED, RETAINED OR COPIED BY EITHER PHYSICAL OR ELECTRONIC MEANS WITHOUT WRITTEN OR EXPRESSED PERMISSION. JDH ARCHITECTS ACCEPTS NO RESPONSIBILITY FOR THE COMPLETENESS, ACCURACY OR COMPATIBILITY OF ELECTRONICALLY TRANSFERRED DOCUMENTS. IF NECESSARY, RECIPIENTS SHOULD REQUEST A HARDCOPY VERSION FOR VERIFICATION. DO NOT SCALE OFF THESE DRAWINGS
	B         ISSUED FOR REF         25/02/2025         KS           A         ISSUED FOR REF         29/01/2025         KS           REV         DESCRIPTION         DATE         INIT.           AMENDMENTS         Init.         Init.         Init.
	PROJECT: PARRAMATTA EAST PUBLIC SCHOOL - UPGRADE CLIENT: DEPARTMENT OF EDUCATION (DOE) ADDRESS: 30-32 BRABYN STREET NORTH PARRAMATTA NSW 2150 AUS DRAWING: FENCE DETAILS
	N



SI11 DOOR SIGNAGE GLAZED EXTERNAL SCALE1:20

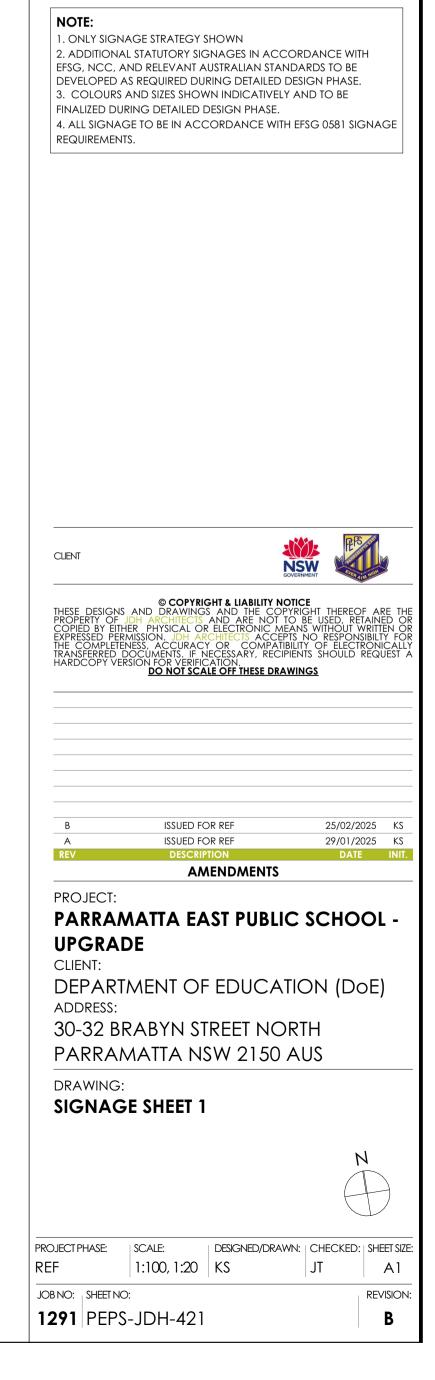
SI11 DOOR SIGNAGE GLAZED INTERNAL SCALE1:20





SI13 ARTWORK DECAL SCALE1:20

SI11 DOOR SIGNAGE SOLID SCALE1:20







01 - ALBERT STREET MAIN ENTRANCE & BLOCK R (FRONT VIEW)







#### SHADOW DIAGRAM - 9AM 21st JUNE SCALE1:1000



SHADOW DIAGRAM - 3PM 21st JUNE SCALE1:1000



SHADOW DIAGRAM - 12PM 21st JUNE SCALE1:1000

_	
	-

CLIENT		
	© COPYRIGHT & LIABILITY	
	s and drawings and the co	DPYRIGHT THEREOF ARE TI I TO BE USED, RETAINED C MEANS WITHOUT WRITTEN C EPTS NO RESPONSIBILTY FO ITIBILITY OF ELECTRONICAL CIPIENTS SHOULD REQUEST
	S AND DRAWINGS AND THE CC JDH ARCHITECTS AND ARE NOT HER PHYSICAL OR ELECTRONIC I RMISSION. JDH ARCHITECTS ACC ENESS, ACCURACY OR COMPA DOCUMENTS. IF NECESSARY, REC RSION FOR VERIFICATION.	DPYRIGHT THEREOF ARE TI TO BE USED, RETAINED C MEANS WITHOUT WRITTEN C IEPTS NO RESPONSIBILTY FC TIBILITY OF ELECTRONICAL CIPIENTS SHOULD REQUEST RAWINGS
PROPERTY OF COPIED BY EIT EXPRESSED PEF THE COMPLET THE COMPLET HARDCOPY VE	S AND DRAWINGS AND THE CO JDH ARCHITECTS AND ARE NOT HER PHYSICAL OR ELECTRONIC J RMISSION. JDH ARCHITECTS ACC ENESS, ACCURACY OR COMPA DOCUMENTS. IF NECESSARY, REC RSION FOR VERIFICATION. <u>DO NOT SCALE OFF THESE DF</u>	DPYRIGHT THEREOF ARE TI TO BE USED, RETAINED C MEANS WITHOUT WRITTEN C IEPTS NO RESPONSIBILITY FC TIBILITY OF ELECTRONICAL CIPIENTS SHOULD REQUEST RAWINGS 25/02/2025 KS 29/01/2025 KS DATE INIT
property of copied by eit expressed per the completing transferred hardcopy ve b a rev project: <b>PARRA/</b> UPGRA CLIENT: DEPAR	S AND DRAWINGS AND THE CO JDH ARCHITECTS AND ARE NOT HER PHYSICAL OR ELECTRONIC / RMISSION. JDH ARCHITECTS ACC ENESS. ACCURACY OR COMPA DOCUMENTS. IF NECESSARY, REC COMPA DOCUMENTS. IF NECESSARY, REC COMPA DO NOT SCALE OFF THESE DF DO NOT SCALE OFF THESE DF ISSUED FOR REF ISSUED FOR REF DESCRIPTION AMENDMENTS MATTA EAST PUBL	DPYRIGHT THEREOF ARE TI TO BE USED, RETAINED C MEANS WITHOUT WRITTEN C IEPTS NO RESPONSIBILTY FC TIBILITY OF ELECTRONICAL CIPIENTS SHOULD REQUEST RAWINGS 25/02/2025 KS 29/01/2025 KS DATE INT S
property of copied by eit expressed per the completing transferred hardcopy ve b b a rev PROJECT: <b>PARRA/</b> UPGRA CLIENT: DEPARA ADDRESS: 30-32 B	S AND DRAWINGS AND THE CO JDH ARCHITECTS AND ARE NOT HER PHYSICAL OR ELECTRONIC / RMISSION. JDH ARCHITECTS ACC ENESS. ACCURACY OR COMPA DOCUMENTS. IF NECESSARY, REC COMPA DOCUMENTS. IF NECESSARY, REC COMPA DO NOT SCALE OFF THESE DF DO NOT SCALE OFF THESE DF ISSUED FOR REF ISSUED FOR REF DESCRIPTION AMENDMENTS MATTA EAST PUBL DE	DPYRIGHT THEREOF ARE TI TO BE USED, RETAINED C MEANS WITHOUT WRITTEN C IEPTS NO RESPONSIBILITY FC TIBILITY OF ELECTRONICAL CIPIENTS SHOULD REQUEST RAWINGS 25/02/2025 KS 29/01/2025 KS DATE INITS IC SCHOOL -
PROPERTY OF COPIED BY EIT EXPRESSED PEF THE COMPLET THE COMPLET THANSFERED HARDCOPY VE B B A REV PROJECT: PARRA/ UPGRA CLIENT: DEPAR A CLIENT: DEPAR A CLIENT: DEPAR A CLIENT: DEPAR A CLIENT: DEPAR A CLIENT: DEPAR A CLIENT: DEPAR A CLIENT: DEPAR A CLIENT: DEPAR A CLIENT: DEPAR A CLIENT:	s and drawings and the co Joh Architects and are not fer physical or electronic / rmission. Joh Architects acc ensor accuracy or compa documents. If necessary, rec ensor for verification. <u>Do not scale off these dr</u> issued for ref issued for ref description Amendments MATTA EAST PUBL DE IMENT OF EDUCA RABYN STREET NO MATTA NSW 2150	25/02/2025 KS 25/02/2025 KS 25/02/2025 KS 29/01/2025 KS 29/01/2025 KS 29/01/2025 KS 29/01/2025 KS 29/01/2025 KS 0ATE INITS
PROPERTY OF COPIED BY EIT EXPRESSED PEF THE COMPLET THE COMPLET THANSFERED HARDCOPY VE B B A REV PROJECT: PARRA/ UPGRA CLIENT: DEPAR A CLIENT: DEPAR A CLIENT: DEPAR A CLIENT: DEPAR A CLIENT: DEPAR A CLIENT: DEPAR A CLIENT: DEPAR A CLIENT: DEPAR A CLIENT: DEPAR A CLIENT: DEPAR A CLIENT:	s and drawings and the co JDH Architects and are not remission. JDH Architects acc eness, accuracy or compa documents. If necessary, rec ension for verification. <u>Do not scale off these dr</u> issued for ref issued for ref description Amendments MATTA EAST PUBL DE IMENT OF EDUCA RABYN STREET NO MATTA NSW 2150 :	25/02/2025 KS 25/02/2025 KS 25/02/2025 KS 29/01/2025 KS 29/01/2025 KS 29/01/2025 KS 29/01/2025 KS 29/01/2025 KS 0ATE INITS
COPIED BY EIT EXPRESSED PEE THE COMPLETI TRANSFERRED HARDCOPY VE B A REV PROJECT: PARRA/ UPGRA CLIENT: DEPAR ADDRESS: 30-32 B PARRA/ DRAWING	S AND DRAWINGS AND THE CO JOH ARCHITECTS AND ARE NOT PHYSICAL OR ELECTRONIC / RMISSION. JOH ARCHITECTS ACC ENESS. ACCURACY OR COMPA DOCUMENTS. IF NECESSARY, REC COMPANY OF REF DO NOT SCALE OFF THESE DF DO NOT SCALE OFF THESE DF DESCRIPTION AMENDMENTS MATTA EAST PUBL DE IMENT OF EDUCA RABYN STREET NO MATTA NSW 2150 : WANALYSIS PLAN	25/02/2025 KS 29/01/2025 KS 29/01/2025 KS 29/01/2025 KS 29/01/2025 KS 29/01/2025 KS 29/01/2025 KS 29/01/2025 KS 29/01/2025 KS 29/01/2025 KS DATE INITS



SITE BOUNDARY

PROPOSED SHADOWS

EXISTING BUILDINGS

ADJACENT GREEN

ADJACENT RESIDENTIAL LOTS

#### DA SHADOW STUDY LEGEND

